A trend count of Kuruwhengi, the New Zealand Shoveler Duck - 2020

By Matthew M^cDougall Fish and Game New Zealand, Eastern Region, Private Bag 3010 Rotorua New Zealand.



24 August 2020

Photo: Eben Herbert

Contents

INTRODUCTION
Survey Design
STUDY SITE
RESULTS
SITES
DISCUSSION
COUNT RESULTS.13SITES13SEX RATIOS13COUNT DATE14ANALYSIS TECHNIQUE14
CONCLUSION AND RECOMMENDATIONS
ACKNOWLEDGMENTS15
REFERENCES
APPENDIX 1
APPENDIX 2
Shoveler Counts Survey Sheet
APPENDIX 3
2020 COUNT DETAILS
APPENDIX 4
COUNT SITE DETAILS
TABLE 1. RELATIVE SUPPORT OF THE LINEAR MODEL (GLM) CF. THE SINE MODEL. THE DELTA AICC INDICATES BOTH THESE MODELS ARE <2 UNITS FROM THE NULL MODEL (I.E. HAVE VERY LITTLE
APPENDIX 1)
 FIGURE 1. TOTAL NATIONAL SHOVELER DUCK HARVEST (MEAN ± 95% CI) 1993–2019. THE LEAST SQUARES ESTIMATE IS SHOWN AS THE RED SOLID LINE

Summary

Fish and Game New Zealand conducted a national count of kuruwhengi, shoveler duck (*Anas rhynchotis*) on 3 August 2020. This is the 21^{st} annual count (2000 – 2020) to monitor change in the New Zealand population. Population change was examined using two methods (1) a variant of the Route Regression method (Geissler and Sauer, 1990) and, (2) totals from 81 sites that have been counted each year for the 21 years.

A total of 11,325 shoveler duck were counted at 240 sites. Over the 21 years the population at these sites appears to be stable, (percentage change =-1.3; 95% Credible Interval -2.4 – -0.01; $n=237^{1}$). Short term (2019-2020) there was no detectable change as the Bayesian credible interval (BCI) estimate spans zero (mean=14.8%; -6 – 40, 95% BCI; n=237). The 2020 total count for sites that have been counted every year (n=81) however, was 18% below the average for the period 2000 – 2019 and was down 29% on last year's count. The long-term trend at these 81 sites indicate no linear increase over the last 21 years ($\beta_{yr}=95.25$, t=1.872, P=0.077).

Sex ratios were examined using a chi-squared test. Males were significantly more numerous (P<0.0001) with a ratio of 1.53 males to female. This sex imbalance is consistent with counts in previous years (1.58 males to females).

Count sites were not randomly selected so inference about national shoveler populations is left to the reader. In future staff are encouraged to record shoveler habitat (name and grid reference; i.e. where shoveler are observed). This data could form the basis for a shoveler habitat database to improve survey design.

Introduction

The effective monitoring of game birds has been set as a high priority by the New Zealand Game Bird Research Committee. As part of achieving this goal it was proposed to monitor shoveler duck within a national framework (Rodway, 1999).

The proposal to monitor shoveler nationally stemmed from the observation that this species is very mobile and tends to disperse nationally (Williams, 1981a, Caithness et al., 2002, Sutton et al., 2002). This compares with other game species in New Zealand such as the mallard (Balham and Miers, 1959, McDougall, 2012) or the paradise shelduck (Williams, 1981b, Barker, 1990) which are more sedentary. Since 2004 grey teal have also been counted to provide data on population trends.

The shoveler duck does not make up a large component of the national hunter bag. Nevertheless, there has been a decrease in harvest since the hunter survey started in 1993 (Figure 1), which is consistent with other species such as the mallard (McDougall, 2020). However, unlike the decrease in mallard harvest, which can be explained by a corresponding decrease in annual hours hunting waterfowl (P<0.0001),

¹ With the 95% credible interval there is a 95% chance that the true estimate lies within the interval, whereas 95% confidence limit is a random variable (LINK, W. A. & BARKER, R. J. 2010. *Bayesian Inference with ecological applications*, London, Elserier. whereby if the sampling were repeated numerous times 95% of these confidence intervals would encompass the true mean (MCCARTHY, M. A. 2007. *Bayesian Methods for Ecology*, New York, Cambridge University Press.).

the decrease in shoveler appears to have little to do with decreasing hours hunting waterfowl (P=0.1) and more to do with a year effect (P<0.0001), or some corresponding change over time such as decreasing daily bag limits/ change in hunter behaviour/ movement away from hunted areas etc.

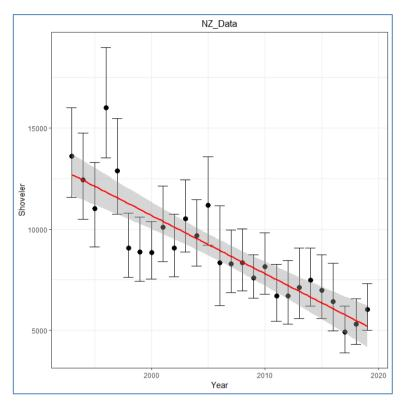


Figure 1. Total national shoveler duck harvest (mean \pm 95% CI) 1993–2019. The least squares estimate is shown as the red solid line.

Method

Survey Design

The aim of the survey is to detect an annual change in the population of shoveler duck at indicator ponds and to monitor long term changes.

$$\lambda = \frac{P_{t+1} - P_t}{P_t}$$

Where:

 λ = Population change at selected shoveler habitats;

 P_t = The population in year t;

 P_{t+1} = The population in year t+1.

Survey forms (Appendix 2) were distributed to all Fish and Game Regions who made them available to observers. The survey forms included pre-printed site name, grid references, the name of last years observer (to try and ensure observes are paired with

the same sites each year) and, site access details. Site information was provided to minimise between year observer variation.

The census date was Monday 3rd of August 2020, to coincide with pre-breeding flock formations (Williams, 1981a). Chosen sites were visited and the number of male and female shoveler duck recorded. Where sex could not be determined due to light conditions, distance, or large numbers, they were recorded as unidentified sex.

Study Site

Shoveler prefer lowland fertile waterways (ponds/lakes etc) (Williams, 1981a). We did not have data on this type of habitat to allow us to randomly select count sites so staff were asked to select a minimum of 10 count sites in each region where shoveler were known to congregate. Over the 20 years 433 sites (range = 207–291 in 2009 and 2001 respectively; Figure 2) have been counted but some get dropped from year to year due to a number of factors including, loss of access and, consistent zero counts.

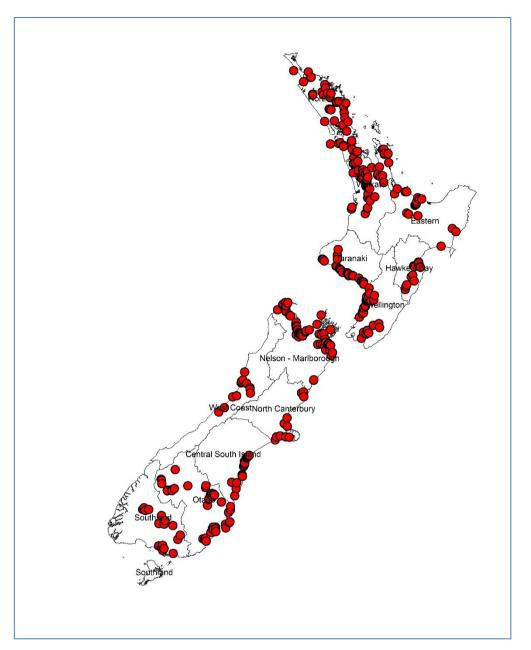


Figure 2. Shoveler count locations (red dots). Black lines are Regional Fish and Game boundaries.

Analysis

Count data was analysed using two different methodologies; (1) sites that have been counted for the 21 years were summed and, (2) a variant on the route regression method (Geissler and Sauer, 1990) where counts were converted to their natural log and a temporal regression line was fitted to each site. An estimate of the mean and variance of all the regression coefficients was then back transformed to provide an estimate of population change.

$$\ln\left(\mathcal{C}_{ij}+1\right)=y_{ij}$$

where C_{ij} is the count at site *i* in year *j*, (*i*=1....*n*; *j*=20002020).

Regression analysis was used for the y_{ij} 's for each site:

$$b_i = \frac{\sum (y_{ij} - \hat{Y})(T_{j-}\hat{T})}{\sum (T_j - \hat{T})}$$
 (Kutner et al., 2005)

Where T_j is the year (*j*=2000......2020) and b_i is the regression coefficient for site *i*.

An estimate of the average regression coefficient across all sites was determined in a Bayesian framework using package R2OpenBUGS (Sturtz et al., 2005) in program R (R Development Core Team, 2018). The prior mean and precision were derived from the regression coefficient over the previous 20 years (2000–2019) for the long-term trend while the prior for the short term trend was left uninformative.

$$\overline{b} = \frac{\sum \widehat{b}_i}{N}$$

The exponent of \overline{b} estimate is back transformed into percentage population change estimate:

$$\hat{\lambda} = (e^{\overline{b}} - 1) \times 100$$
 (Rosenberg, 1998)

Male: Female Ratio

The chi-square goodness of fit test was used to test whether the expected ratio of 50:50 males to females was observed.

$$\chi^{2} = \sum_{i=1}^{k} \frac{(O-E)^{2}}{E}$$

Where:

 E_i = The expected frequency of the ith class O_i = The observed frequency of the ith class

Degrees of freedom; v = k-1 = 2-1 = 1

The Hypothesis is:

Ho: That the ratio of males to females is 50:50,

 $H_{A:}$ The ratio of males to females is not 50:50.

Results

Sites

A total of 240 sites were counted throughout New Zealand (Table 3; Appendix). The number of sites counted in each region varied from 9-37. 81 of these sites have been counted for the past 21 years. There were 2 new sites (not counted in previous years) and 17 sites that were counted in 2019 but not counted in 2020.

Count Spread

80% of the 240 sites were counted on the 3rd of August 2020 and 8% on the 4^{th} of August. The remainder were counted between 2 - 10 August 2020.

Count Results

11,325 shoveler were counted throughout the country) down on last year's 13,617 (Table **4**).

The trend (average regression coefficient) over the 20 years indicates effectively no change in the shoveler population at the sites counted (percentage change =-1.3; 95% BCI -2.5 - -0.002; n=237; Figure 3). The estimate of the average regression coefficient for the last two years (2019 – 2020) was positive 14.7%; 95% BCI -6 – 40) however the 95% credible limits span zero (indicating no detectable change). Irrespective of this, the lower limit is close to zero indicating an increase over the last two years is possible.

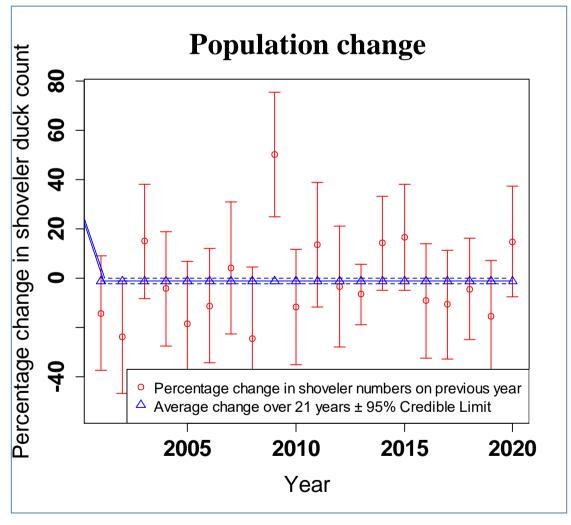


Figure 3. Percentage annual change in shoveler count (red point estimates $\pm 95\%$ BCI). Blue line is percentage change over the 21 years ($\pm 95\%$ BCI; *n*=237).

The sites that have been counted each year (n=81) indicate no linear increase or decrease over time. Two models were analysed to predict population change at these

sites, a linear model (GLM) and, a cyclic model (Sine). There was no evidence that these models were any different from the Null model (Figure 4; Table 1).

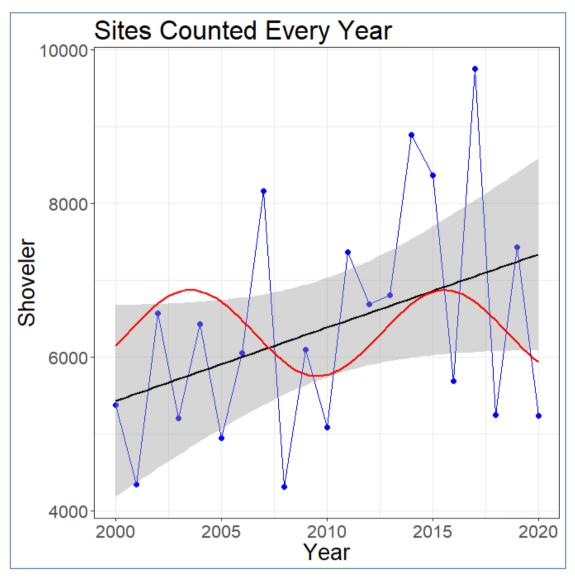


Figure 4. Total shoveler count (blue dots) of the sites that have been counted for all 21 years (n=81). The linear model (black solid line ±95% CI grey shading) and the red sine model were only marginally a better fit to the data than the Null model.

Table 1. Relative support of the linear model (GLM) cf. the Sine model. The delta
AICc indicates both these models are <2 units from the Null model (i.e. have very
little support).

Model	AICc	Delta AICc	AICc Weights	Model Likelihood	Number of Parameters
GLM	368.422	0.000	0.439	1.000	3
Sine	368.926	0.504	0.342	0.777	4
Null	369.814	1.392	0.219	0.499	2

Male female ratios

The 2020 male: female ratio was 1.54 which differs from the 50:50 ratio hypothesised ($\chi^2 = 255.12$; P<0.0001). This is consistent with previous years (Table 2). Over the 21 years the average ratio of recorded males to recorded females is 1.58 ($\chi^2 = 5071.4$; P<0.0001).

Year	M:F Ratio
2000	1.55
2001	1.56
2002	1.48
2003	1.48
2004	1.41
2005	1.52
2006	1.27
2007	1.38
2008	1.64
2009	1.71
2010	1.63
2011	1.67
2012	2.15
2013	1.48
2014	1.63
2015	1.62
2016	1.57
2017	1.62
2018	1.56
2019	1.6
2020	1.53

Table 2. Male: Female Ratio by year

			-										
Region	Northland	Auckland/ Waikato	Eastern	Taranaki	Hawke's Bay	Wellington	Nelson/ Marlbo	West Coast	Island North Canterbury	Central South	Otago	Southland	Total
2000	19	47	17	23	10	18	63	10	7	16	42	16	288
2001	20	48	17	23	10	22	67	11	8	17	32	16	291
2002	23	27	17	15	9	20	45	12	9	20	30	15	242
2003	21	26	16	16	9	22	43	14	8	20	30	16	241
2004	18	17	18	16	9	23	44	13	9	20	29	16	232
2005	21	22	18	23	9	23	56		7	20	31	16	246
2006	16	21	18	18	11	23	55	12	9	20	27	16	246
2007	22	20	18	22	11	23	42	12	9	20	29	16	244
2008	12	20	19	11	10	23	33	12	9	22	21	16	208
2009	10	21	17	11	11	24	26	12	9	22	23	16	202
2010	12	21	19	21	11	29	26	12	8	22	25	16	222
2011	12	20	16	22	11	32	26	12	5	22	26	16	220
2012	13	20	16	22	10	32	26	12	7	22	31	17	228
2013	15	20	19	23	10	32	26	13	8	22	32	12	232
2014	15	20	20	25	10	32	26	13	8	22	31	17	239
2015	15	20	20	25	12	32	26	13	9	22	35	17	246
2016	19	21	19	25	11	31	26	13	9	22	35	17	248
2017	21	21	17	25	11	31	24	13	9	22	38	17	249
2018	26	21	17	25	9	30	23	13	9	22	38	17	250
2019	29	22	18	26	9	30	21	14	9	22	38	17	255
2020	29	21	17	25	9	21	21	14	9	21	37	16	240

Table 3. Number of sites counted by year and region

Row Labels	2004	2005	2006	2007	2008	2009	2010	2011	2012	2013	2014	2015	2016	2017	2018	2019	2020
Auckland/Waikato	2004	2005	2000	2007	2005	2005	2010	-011		2013	2024	2015	2010	2017	2010	2015	2020
Sum of Shoveler Males	186	322	222	62	123	201	572	619	175	475	498	614	355	272	253	417	398
Sum of Shoveler Females	139	227	150	36	69	161	328	222	102	303	379	406	258	161	143	193	202
Sum of Shoveler Unknown Sex	1602	151	2210	1548	1010	934	268	2247	713	982	4144	1751	1450	1826	1695	2239	2632
Sum of Total Shoveler	1927	700	2582	1646	1202	1296	1168	3088	990	1760	5021	2771	2063	2259	2091	2849	3232
Sum of Grey Teal	348	732	15	98	0	12	511	101	446	1000	348	293	187	424	505	301	205
Central South Island																	
Sum of Shoveler Males	168	174	267	220	267	825	265	228	1296	191	1161	442	352	450	178	99	391
Sum of Shoveler Females	115	127	210	154	122	242	122	183	67	97	437	243	191	328	110	63	245
Sum of Shoveler Unknown Sex	52	134	18	56	98	49	281	33	99	511	16	38	125	147	53	188	47
Sum of Total Shoveler	335	435	495	430	487	1116	668	444	1462	799	1614	723	668	925	341	350	683
Sum of Grey Teal	510	3033	2143	1817	4882	4303	3467	5980	3011	3102	3746	2573	2395	3731	1182	3383	3991
Eastern																	
Sum of Shoveler Males	638	216	99	162	57	119	149	60	96	64	110	189	112	64	68	87	140
Sum of Shoveler Females	402	82	58	104	40	72	58	31	62	42	91	166	86	37	44	61	99
Sum of Shoveler Unknown Sex	91	697	936	534	1027	59	731	174	129	163	80	41	265	53	112	180	69
Sum of Total Shoveler	1131	995	1093	800	1124	250	938	265	287	269	281	396	463	154	224	328	308
Sum of Grey Teal	38	146	113	111	44	149	92	208	83	438	173	300	57	131	86	187	181
Hawke's Bay																	
Sum of Shoveler Males	357	355	55	183	97	161	430	223	128	51	17	91	621	1395	140	246	209
Sum of Shoveler Females	235	246	36	133	102	77	148	115	105	36	15	76	280	595	60	321	149
Sum of Shoveler Unknown Sex	2501	2093	2834	4243	1803	2758	2373	1988	3054	2644	1615	2830	703	2377	1662	1515	52
Sum of Total Shoveler	3093	2694	2925	4559	2002	2996	2951	2326	3287	2731	1647	2997	1604	4367	1862	2082	410
Sum of Grey Teal	283	3836	458	2529	212	854	385	375	161	277	260	18	382	1667	5	0	62

Table 4. Shoveler and grey teal count by region (2004–2020; 2000 – 2003 data is shown in Appendix 1)

Nelson/Marlborough																	
Sum of Shoveler Males	155	205	169	135	143	236	82	165	257	132	71	134	181	167	176	138	290
Sum of Shoveler Females	120	141	111	93	112	179	69	96	183	126	47	58	143	102	63	77	120
Sum of Shoveler Unknown Sex	366	1055	851	1373	327	885	668	694	1707	2230	1615	1714	1525	1108	2213	1507	1944
Sum of Total Shoveler	641	1401	1131	1601	582	1300	819	955	2147	2488	1733	1906	1849	1377	2452	1722	2354
Sum of Grey Teal	957	1220	170	468	105	547	872	115	66	247	110	77	350	347	207	166	329
North Canterbury																	
Sum of Shoveler Males	181	120	108	636	27	148	106	101	186	80	194	128	217	561	188	88	156
Sum of Shoveler Females	152	124	89	586	21	112	122	92	102	56	116	88	184	568	132	67	138
Sum of Shoveler Unknown Sex	73	65	482	256	0	75	13	0	0	62	68	164	240	0	86	2046	155
Sum of Total Shoveler	406	309	679	1478	48	335	241	193	288	198	378	380	641	1129	406	2201	449
Sum of Grey Teal	4014	3570	4135	1966	86	0	510	1025	250	23	178	445	640	880	589	2253	153
Northland																	
Sum of Shoveler Males	60	41	24	12	64	17	23	33	101	46	54	67	14	57	116	64	112
Sum of Shoveler Females	46	27	28	9	73	12	24	13	76	31	26	36	8	42	58	44	53
Sum of Shoveler Unknown Sex	1	0	0	0	0	0	0	1	0	0	0	0	0	0	6	0	10
Sum of Total Shoveler	107	68	52	21	137	29	47	47	177	77	80	103	22	99	180	108	175
Sum of Grey Teal	246	158	43	44	37	73	13	67	36	46	159	99	56	42	67	58	125
Otago																	
Sum of Shoveler Males	110	760	578	568	296	350	266	158	482	417	148	183	391	1412	300	487	392
Sum of Shoveler Females	96	509	532	475	120	331	233	204	444	348	285	128	346	982	183	378	332
Sum of Shoveler Unknown Sex	1103	241	213	423	535	338	430	845	57	737	639	1387	354	23	448	436	541
Sum of Total Shoveler	1309	1510	1323	1466	951	1019	929	1207	983	1502	1072	1698	1091	2417	931	1301	1265
Sum of Grey Teal	1496	1926	1940	863	895	361	810	392	759	2773	1091	800	735	1256	871	1053	628
Southland																	
Sum of Shoveler Males	98	216	117	228	126	114	183	430	489	337	380	393	782	460	487	614	516
Sum of Shoveler Females	101	116	103	133	68	72	93	257	243	153	214	240	457	155	219	213	196

Sum of Shoveler Unknown Sex	1118	640	359	519	204	569	537	102	128	0	105	22	63	50	26	49	4
Sum of Total Shoveler	1317	972	579	880	398	755	813	789	860	490	699	655	1302	665	732	876	716
Sum of Grey Teal	268	243	317	128	377	604	175	295	429	144	195	271	448	344	246	298	770
Taranaki																	
Sum of Shoveler Males	30	72	8	25	26	51	85	203	147	207	227	326	194	198	190	199	178
Sum of Shoveler Females	25	58	3	22	10	27	63	134	86	124	120	161	88	80	66	75	69
Sum of Shoveler Unknown Sex	238	3	121	124	0	40	82	115	37	29	11	692	16	47	268	218	54
Sum of Total Shoveler	293	133	132	171	36	118	230	452	270	360	358	1179	298	325	524	492	301
Sum of Grey Teal	7	44	76	23	0	29	98	93	43	34	160	397	55	171	286	196	125
Wellington																	
Sum of Shoveler Males	203	152	114	489	347	461	366	565	657	569	303	491	979	459	674	215	533
Sum of Shoveler Females	94	78	67	214	220	293	265	313	364	412	202	289	623	335	682	169	567
Sum of Shoveler Unknown Sex	367	311	243	60	108	116	45	175	196	72	44	419	88	135	51	827	135
Sum of Total Shoveler	664	541	424	763	675	870	676	1053	1217	1053	549	1199	1690	929	1407	1211	1235
Sum of Grey Teal	269	322	146	381	84	178	216	217	169	292	203	354	374	226	321	832	643
West Coast																	
Sum of Shoveler Males	89		48	55	71	54	35	82	80	48	68	34	50	42	27	62	128
Sum of Shoveler Females	85		38	51	47	30	42	49	71	36	54	22	40	36	24	35	69
Sum of Shoveler Unknown Sex	66		71	0	3	0	0	0	0	4	0	85	0	9	0	0	0
Sum of Total Shoveler	240		157	106	121	84	77	131	151	88	122	141	90	87	51	97	197
Sum of Grey Teal	210		91	79	270	83	142	317	206	113	69	278	446	121	405	377	337
Total Sum of Shoveler Males	2275	2633	1809	2775	1644	2737	2562	2867	4094	2617	3231	3092	4248	5537	2797	2716	3443
Total Sum of Shoveler Females	1610	1735	1425	2010	1004	1608	1567	1709	1905	1764	1986	1913	2704	3421	1784	1696	2239
Total Sum of Shoveler Unknown Sex	7578	5390	8338	9136	5115	5823	5428	6374	6120	7434	8337	9143	4829	5775	6620	9205	5643
Total Sum of Total Shoveler	11463	9758	11572	13921	7763	10168	9557	10950	12119	11815	13554	14148	11781	14733	11201	13617	11325
Total Sum of Grey Teal	8646	15230	9647	8507	6992	7193	7291	9185	5659	8489	6692	5905	6125	9340	4770	9104	7549

Discussion

Fish and Game staff and volunteers conducted the 21st annual national shoveler count in August 2020. Although termed National the sites were not randomly selected, so the survey is considered an index of population status.

Count Results

Both the methods of assessing population at the count sites indicate little or no longterm change. However, this survey does not account for detectability or observer bias. Detectability is influenced by the distance from the observer to the birds, cover, weather, light etc. The observer bias is influenced by such things as skill and the type of binoculars they use. To overcome some of this bias survey sheets are circulated prior to the count with details of who conducted the count in the preceding year, to try and ensure that the same person counts the same sites each year with instructions on where to count the birds from (i.e. standardise the observation point). Detectability is difficult to accurately assess and may bring its own set of bias and inaccuracy (depending on the surveyor). In some larger wetland complexes

inaccuracy (depending on the surveyor). In some larger wetland complexes detectability may also change due wetland water levels as birds may be more concentrated or widely dispersed depending on habitat availability, particularly in tidal areas. Shoveler however generally, appear to occupy the same areas of the wetlands from year to year, perhaps reducing the consequences of not recording detectability.

Analysis of all the sites indicates the population over the long term may have decreased marginally (annually 1.3%) while the sites that have been counted each year indicate no change over time (but see comments below).

Sites

The non-random selection of survey sites is a weak point in the monitoring programme. Ideally a random sample would be taken from all shoveler habitat but as we have not mapped national shoveler habitat this cannot be easily done. Staff should be encouraged to record shoveler habitat during their normal activities to enable the development of a shoveler habitat database. Alternatively, we could use GIS to map highly fertile wet areas and randomly sample ponds within these zones. Land Environments of New Zealand (LENZ; Leathwick et al., 2003) could be used to assist in developing fertile wet GIS layers. Another option would be to canvas hunters during the gamebird harvest survey in order to help identify areas that staff may not be aware of.

The consequence of non-random habitat selection is that no formal inference about the status of the national population can be made. Readers will have to judge for themselves if 230 odd counts are a fair representation of the National shoveler population.

Sex ratios

The consistent imbalance of males: females in the count data may be due to the ease of distinguishing a male shoveler from other waterfowl at this time of the year, or it may be that males were identified as males and females as unidentified sex, or it may be a true reflection of the population balance. This imbalance is very similar to mallards trapped for banding in the Eastern Region (1.5 juvenile males: juvenile females; 1.35 adult males: adult females) (McDougall, 2010) and many other dabbling duck populations globally which is largely attributed to sex specific mortality. Shoveler banding data (Department of Conservation band schedules 1973 – 1986) further corroborates these observations with an imbalance of 2.5 mallard males to females (McDougall unpublished data).

Count Date

The 3rd of August was chosen as count date. This date coincides with the end of the waterfowl season and the pre-breeding flocks that begin to gather at the end of July (Williams, 1981a). The timing of the count is a compromise between females moving away to nest and the end of the waterfowl season.

The count date was brought forward in 2001, following comments from a number of observers that they believed the 20^{th} of August was too late. They considered the lack of females was an indication that they had already left to breed. The male female ratios reported in Table **2** doesn't support this supposition (the ratio in 2000 is no different from subsequent years when the count was earlier. Williams (1981a) reports shoveler sex ratios as almost two males to one female and reports that most pairs are established by September and are starting to leave the flocks to nest. It is likely that the imbalance in the sex ratio is a true reflection of the population dynamics at the time of the count rather than a large number of females away nesting.

Analysis technique

A regression estimate of the natural log of the count data over time was calculated and the average of these slope estimates were back transformed to indicate annual percentage population change. We have termed this a variant on the route regression method. Using the route regression method is useful where counted sites are not consistent from year to year. In addition:

- New sites can be included.
- Small sites are comparable to large sites.
- Sites that are disturbed or missed don't affect the estimate (but may affect the error of the estimate).
- The estimate is an estimate of the change in population with an associated error.

Nevertheless, this method provides no insight on the total population size and, as alluded to above, is compromised by lack of randomisation in count site selection. Further the variance estimates shown in the graph don't account for the individual variance of each regression estimate nor detection probabilities. Therefore, the very tight BCI around the trend estimates are underestimating the true variability. Consequently, the very small decrease that is reported may not be a true representation of the long-term trend.

Managers are left to judge for themselves if the average trend of approximately 240 sites is going to be indicative of the population at large. The 81 sites counted each year probably provide a good basis for a longitudinal study, however these sites might be preferred shoveler habitat and not reflect what is happening to the wider

population. The counts at these sites may in fact increase in years when other habitat has dried up or is sub-optimal and the population has decreased.

Conclusion and Recommendations

Shoveler duck at the sites counted appear to be relatively stable over the long term.

Fish and Game should consider a review of the survey. The review could consider:

- Inclusion of randomly selected sites (some form of random stratified design)¹?
- Consider creating a database of known shoveler habitat.
- Is it useful to know the size of the national population of shoveler duck (for example every five years), or density (shoveler km⁻²)?
- Should Fish and Game agree on a national harvest strategy given the presumption that the population is monitored as such?

Further, this report highlights the decreasing mean annual harvest of shoveler duck nationally. This warrants further investigation.

Acknowledgments

The assistance of all Fish and Game Councils and their staff is acknowledged, as well as all the individuals and organisations such as the Ornithological Society whose help in the counts was greatly appreciated.

¹ An application for research funding was being prepared just prior to the Covid-19 outbreak. Given the predicted loss of income this application has been put on hold.

References

- BALHAM, R. W. & MIERS, K. H. 1959. Mortality and survival of grey and mallard ducks in banded in New Zealand. *In:* AFFAIRS, N. Z. D. O. I. (ed.).
- BARKER, R. J. 1990. Paradise shelduck band recoveries in the Wanganui District. *Notornis*, 26, 173-181.
- CAITHNESS, T., CHEYNE, J., NEILSON, M., ROOK, H., SUTTON, R. & WILLIAMS, M. 2002. Post-moult dispersal of Australasian shoveler (Anas rhynchotis) within New Zealand. *Notornis*, 49, 219-232.
- GEISSLER, P. H. & SAUER, J. R. 1990. Topics in route-regression analysis. Biological report. U. S. Fish and Wildlife Service. Washington DC[BIOL. REP. U. S. FISH WILDL. SERV. J. 90.
- KUTNER, M. H., NACHTSHEIM, C. J., NETER, J. & LI, W. 2005. Applied Liner Statistical Models, New York, McGram-Hill Irwin.
- LEATHWICK, J., WILSON, G., RUTLEDGE, D., WARDLE, P., MORGAN, F., JOHNSTON, K., MCLEOD, M. & KIRKPATRICK, R. 2003. *Land Environments of New Zealand*, David Bateman Ltd., Auckland.
- LINK, W. A. & BARKER, R. J. 2010. *Bayesian Inference with ecological applications*, London, Elserier.
- MCCARTHY, M. A. 2007. *Bayesian Methods for Ecology*, New York, Cambridge University Press.
- MCDOUGALL, M. 2010. 2009-2010 Banding Report Fish and Game New Zealand, Eastern Region.: Fish & Game NZ, Eastern Region.
- MCDOUGALL, M. 2012. Towards Adaptive Management of Parera and Mallard Duck in New Zealand. Conservation Biology Thesis, Massey.
- MCDOUGALL, M. B. 2020. 2019 National Game Bird Hunter Survey. Rotorua: Fish and Game NZ.
- R DEVELOPMENT CORE TEAM. 2018. *R: A language and environment for statistical computing, reference index version 3.5.1. R Foundation for Statistical Computing* [Online]. Vienna, Austria. Available: <u>http://www.R-project.org</u> [Accessed].
- RODWAY, M. Year. Internal Fish and Game Report, from the Game bird technical committee to Fish and Game NZ. *In:* Game bird monitoring seminar, September 1 – 3 1999 1999 Christchurch.
- ROSENBERG, D. 1998. Methods for analyzing trend data. Analytical methods in maternal and child health. Available from: URL: www. uic. edu/sph/dataskills/publications.
- STURTZ, S., LIGGES, U. & GELMAN, A. 2005. R2WinBUGS: A Package for Running WinBUGS from R. *Journal of Statistical Software*, 12, 1-6.
- SUTTON, R., CHEYNE, J., NEILSON, M. & WILLIAMS, M. 2002. Recoveries of Australasian shoveler (Anas rhynchotis) banded as ducklings in southern New Zealand. *Notornis*, 49, 209-218.
- WILLIAMS, M. 1981a. The Duckshooter's Bag, The Wetland Press, wellington NZ.
- WILLIAMS, M. 1981b. Recoveries of paradise shelducks banded in the Taihape, Nelson, Marlborough, Waitaki and Southland districts, Te Rau Press.

Appendix 1

Table 5. Count data 2000 - 2004

Row Labels	2000	2001	2002	2003	2004
Auckland/Waikato					
Sum of Shoveler Males	561	356	181	242	186
Sum of Shoveler Females	397	240	94	176	139
Sum of Shoveler Unknown Sex	168	1434	259	987	1602
Sum of Total Shoveler	1126	2030	534	1405	1927
Sum of Grey Teal				0	348
Central South Island					
Sum of Shoveler Males	0	229	166	241	168
Sum of Shoveler Females	0	138	140	167	115
Sum of Shoveler Unknown Sex	629	94	160	31	52
Sum of Total Shoveler	629	461	466	439	335
Sum of Grey Teal					510
Eastern					
Sum of Shoveler Males	549	232	77	177	638
Sum of Shoveler Females	288	124	60	121	402
Sum of Shoveler Unknown Sex	285	2786	683	931	91
Sum of Total Shoveler	1122	3142	820	1229	1131
Sum of Grey Teal					38
Hawke's Bay					
Sum of Shoveler Males	446	400	267	307	357
Sum of Shoveler Females	304	281	200	188	235
Sum of Shoveler Unknown Sex	2404	1055	3059	1575	2501
Sum of Total Shoveler	3154	1736	3526	2070	3093
Sum of Grey Teal					283
Nelson/Marlborough					
Sum of Shoveler Males	111	116	122	198	155
Sum of Shoveler Females	61	100	94	204	120
Sum of Shoveler Unknown Sex	453	22	27	301	366
Sum of Total Shoveler	625	238	243	703	641
Sum of Grey Teal					957
North Canterbury					
Sum of Shoveler Males	83	38	278	482	181
Sum of Shoveler Females	68	27	124	308	152
Sum of Shoveler Unknown Sex	185	143	124	10	73
Sum of Total Shoveler	336	208	526	800	406
Sum of Grey Teal					4014
Northland					
Sum of Shoveler Males	30	53	28	53	60
Sum of Shoveler Males Sum of Shoveler Females	30 27	53 44	28 26	53 49	60 46

Sum of Grey Teal

Sull of Orey Teur					240
Otago					
Sum of Shoveler Males	0	800	662	123	110
Sum of Shoveler Females	0	505	507	105	96
Sum of Shoveler Unknown Sex	1073	136	290	826	1103
Sum of Total Shoveler	1073	1441	1459	1054	1309
Sum of Grey Teal					1496
Southland					
Sum of Shoveler Males	369	260	27	92	98
Sum of Shoveler Females	210	164	22	96	101
Sum of Shoveler Unknown Sex	56	134	806	651	1118
Sum of Total Shoveler	635	558	855	839	1317
Sum of Grey Teal					268
Taranaki					
Sum of Shoveler Males	76	100	155	135	30
Sum of Shoveler Females	47	84	114	98	25
Sum of Shoveler Unknown Sex	210	196	165	68	238
Sum of Total Shoveler	333	380	434	301	293
Sum of Grey Teal					7
Wellington					
Sum of Shoveler Males	246	480	253	455	203
Sum of Shoveler Females	196	244	104	150	94
Sum of Shoveler Unknown Sex	755	459	815	787	367
Sum of Total Shoveler	1197	1183	1172	1392	664
Sum of Grey Teal					269
West Coast					
Sum of Shoveler Males	39	34	37	125	89
Sum of Shoveler Females	18	37	40	115	85
Sum of Shoveler Unknown Sex	48	49	32	50	66
Sum of Total Shoveler	105	120	109	290	240
Sum of Grey Teal					210
Total Sum of Shoveler Males	2510	3098	2253	2630	2275
Total Sum of Shoveler Females	1616	1988	1525	1777	1610
Total Sum of Shoveler Unknown					
Sex	6266	6513	6420	6217	7578
Total Sum of Total Shavelan	40000	1159	1019	1062	1146
Total Sum of Total Shoveler	10392	9	8	4	3
Total Sum of Grey Teal				0	8646

Appendix 2

Shoveler Counts Survey Sheet

Fish & Game Region:	Observer:
Date:	Time:
Location:	_ Grid ref:
Map No (260 Series):	-
Access Details:	
Weather Conditions	
Wind direction:	Wind Strength ¹ :
Cloud ² :	Rain ³ :
Shoveler Males:	-
Shoveler Females:	_
Shoveler unknown sex:	_
Total Shoveler:	_
Comments:	

<u>Please return completed form to your nearest Fish and Game Office</u> If you have any queries phone Matthew M^cDougall 07-357-5501 (wk) 07-357-2687 (AH)

 ¹ Wind strength: Nil, moderate, Strong.
 ² Cloud: Estimate percentage cover; eg no cloud 0%, complete cover 100% cover.

³ Rain: Drizzle, Moderate Showers, Heavy Showers, Moderate, Heavy.

Appendix 3

2020 Count Details

Region	Auckland/Waikato				
	Site	Males	Female	Unknown	Total
	Caldwells Dam	31	14	0	45
	Chick's Pond	0	0	0	0
	Clarks Bay Shelbank	21	16	0	37
	David Saxton Wetland	0	0	0	0
	Fisher Pond	0	0	0	0
	Helensville Oxy. Ponds	11	5	0	16
	Kidds, Karaka	13	5	0	18
	Lake Waikare	0	0	2440	2440
	Leighton's Lake	85	39	0	124
	Mangere Water Storage	36	17	0	53
	Meremere WWTP	0	0	0	0
	North Shore Oxy. Ponds	3	3	0	6
	Ralph Road Ponds	0	0	0	0
	Rhyburns Lagoon	54	33	80	167
	Strakas Refuge	16	7	0	23
	Tee Head Pond	12	9	4	25
	Tuakau Oxy. Ponds	95	46	0	141
	Wairewa Oxy. Ponds	0	0	0	0
	Wellsford Oxy Ponds	21	8	0	29
	Whangamarino	0	0	108	108
	Whitney's Lake	0	0	0	0
Destau		1			

Region

Central South Island

Site	Males	Female	Unknown	Total
All Day Bay Lagoon	0	0	0	0
Bells Irrigation Pond	6	3	0	9
Bortons Settling Pond	0	0	0	0
Devils Bridge Wetland	9	8	10	27
Horseshoe Lagoon	0	0	0	0
Normanby Lagoon	5	5	15	25
Old Orari Lagoon	3	1	0	4
Opihi Lagoon Nth Arm	25	10	0	35
Opihi Lagoon Sth Arm	1	1	0	2
Orari Lagoon	0	0	0	0

Otipua Wetland	17	11	0	28
Pareora Freezing Works	0	0	0	0
Pareora Lagoon	0	0	0	0
Pig Hunting Creek Lagoon	0	0	0	0
Rooneys Pond	5	4	0	9
Saltwater Creek	23	15	0	38
Smithfield Settling Pond	0	0	0	0
Spider Lagoon	2	1	0	3
Wainono Lagoon	193	116	0	309
Wainono Reserve	97	66	0	163
Washdyke Lagoon	5	4	22	31

Eastern

Site	Males	Female	Unknown	Total
Aniwhenua Lake	5	4	0	9
Awaiti Wildlife	3	4	0	7
Bethleham Wetlands	7	6	0	13
Bookers Pond	0	0	0	0
Braemar Lagoon	5	4	2	11
East Valley Pond	0	0	0	0
Kaituna Cut	16	9	2	27
Kaituna Wildlife	5	4	0	9
Kawerau Road Pond	0	0	0	0
Matata Wildlife Refuge	26	9	0	35
Poverty Bay Golf Club	47	37	0	84
Repongaere Lake	0	0	0	0
Rotomahana Wildlife	9	8	17	34
Rotoroa Lake	0	0	34	34
Tamurenui Lake	0	0	0	0
Thornton Lagoon	17	14	0	31
Whakaki Lagoon	0	0	14	14

Region

Hawke's Bay

Site	Males	Female	Unknown	Total
Clive East Road	22	14	0	36
Horseshoe Lake	2	3	22	27
Lagoon Farm	45	21	0	66
Pirimu	25	18	0	43
Poukawa	0	0	0	0
Turfrey Swamp	16	12	0	28
Waitangi (Horseshoe)	45	31	0	76
Westshore Ponds	14	17	0	31

	Willow Dam	40	33	30	103
Region	Nelson/Marlboro	ugh			
	Site	Males	Female	Unknown	Total
	Bell's Island	7	1	0	8
	Best Island	0	0	0	0
	Big Lagoon	0	0	930	930
	Coastal Highway Pond	13	5	0	18
	Corder Pond	0	0	0	0
	Havelock Estuary	0	0	86	86
	Kumaras/Oxidation Ponds	14	7	0	21
	Kumera Estuary	4	2	0	6
	Lake Grassmere	0	0	0	0
	Maori Lookout	0	0	410	410
	Mapua	0	0	0	0
	Mapua School	0	0	0	0
	Motueka Sandspit	0	0	0	0
	Moutere Inlet	0	0	0	0
	Mouth of O'Connor's	18	0	10	28
	Oxidation Ponds	0	0	88	88
	Pearl Creek	0	0	0	0
	Port Motueka Estuary	5	2	0	7
	Te Aropipi Channel	0	0	420	420
	Wakapuaka Oxidation	227	101	0	328
	Wakapuaka Pond	2	2	0	4
Region	North Canterbury	/			
	Site	Males	Female	Unknown	Total
	Cheviot Settling Ponds	35	25	0	60
	Coopers Lagoon	20	21	0	41
	Greenpark Sands (Lake	0	0	0	0
	Harts Creek Reserve	15	15	0	30
	Lake Ellsmere - Kaituna	30	30	155	215
	Lake Forsyth	7	7	0	14
	St Annes Lagoon	45	33	0	78
	Styx Mill Reserve	4	7	0	11
	The Sister Ponds	0	0	0	0
Region	Northland				
	Site	Males	Female	Unknown	Total
	Borrowcut Wetland	0	0	0	0
	Dargaville (Oxidation	0	0	0	0
	Flaxmill Wetland	0	0	0	0

Glinks Gully	0	0	0	0
Greenheart Pond	0	0	0	0
Hikurangi Oxidation	3	5	0	8
Hokianga (Rawene	15	6	0	21
Kaitaia Oxidation Ponds	52	20	0	72
Kaiwaka Rail Pond	0	0	10	10
Karikari Oxidation	3	3	0	6
Kawakawa Wetlands	18	7	0	25
Lake Omapere Kaikohe	0	0	0	0
Lake Ora	5	1	0	6
Lake Owhareiti	0	0	0	0
Mangawhai Pond	0	0	0	0
Ngunguru Oxidation	1	1	0	2
Opahi Swamp	0	0	0	0
Port Marsden Hwy	1	1	0	2
Rawene	7	5	0	12
Red Hill	0	0	0	0
Ruakaka Oxidation	0	0	0	0
Smiths Irrigation	0	0	0	0
Taipa Marsh	0	0	0	0
Taipa Oxidation Ponds	6	4	0	10
Waipu Oxidation Ponds	0	0	0	0
Wairua wetlands	0	0	0	0
Waitangi Wetlands	0	0	0	0
Waro Lake	0	0	0	0
Whangarei	1	0	0	1
Otago				

Site	Males	Female	Unknown	Total
Balclutha Backwater	0	0	0	0
Balclutha Oxidation	55	40	0	95
Blakelys Dam	0	0	39	39
Blueskin Bay	0	0	0	0
Borrow Pits Carr's Oxbow	10	6	0	16
Creamery RD Pond	2	2	0	4
Duffys Lane	0	0	0	0
Finegand WR	0	0	0	0
Hawksbury Lagoon	0	0	36	36
Inch Clutha WMR	6	6	0	12
Kaikorai Estuary	0	0	0	0

Kaitangita Oxidation	0	0	0	0
Kogans Bridge Oxbows	0	0	0	0
Lake Tuakitoto	80	86	225	391
Lake Waihola	3	3	0	6
Lake Waipori	3	3	0	6
Lone Pine Reservior	22	17	0	39
Mathias Dam	0	0	4	4
McSkimmings Pond	0	0	0	0
Merton Arm	0	0	0	0
Old River Channel	20	16	0	36
Palmerston Oxidation	0	0	0	0
Patersons Dam	34	26	0	60
Prison Oxidation Ponds	0	0	0	0
Puerua River Estuary	30	25	0	55
Ranfurly Sewage	12	7	0	19
Rutherfords Dam	0	0	68	68
Sinclair Wetland	0	0	0	0
Stirling Oxidation	0	0	0	0
Styx	0	0	85	85
Taieri Lake	0	0	36	36
Taieri Mouth School	0	0	0	0
Takitakitoa Wetlands	110	90	0	200
Tomahawk Lagoon	0	0	0	0
Tomahawk Lagoon	5	5	0	10
Waikouaiti Sewage	0	0	48	48
Southland				

Site	Males	Female	Unknown	Total
Acton Downs Pond	1	1	0	2
Big Lagoon	2	1	0	3
City Lagoon	177	56	0	233
Daffodil Bay	24	9	0	33
Dawson City GMA	2	1	0	3
Gore Oxidation Ponds	177	67	2	246
Lake Murihiku	5	2	0	7
Lake Te Anau Outlet	0	0	0	0
Lumsden Oxidation Ponds	25	10	0	35
Mataura Oxidation	17	7	0	24
Outlet Area Kakapo	0	0	0	0
Peter Menlove's Pond	7	6	0	13

	Riversdale Gravel Pit	0	0	0	0
	Ryan's Pond	3	3	2	8
	Te Anau Oxidation Ponds	11	4	0	15
	Waimatuku Wetland	65	29	0	94
jion	Taranaki				

Site	Males	Female	Unknown	Total	
Eltham Oxidation Ponds	19	6	0	25	
Hawera Oxidation Ponds	16	6	0	22	
Julian's Lake	23	11	0	34	
Kaitoke Lake	7	2	0	9	
Lake Herengawe	0	0	0	0	
Lake Marahau	0	0	0	0	
Lake Oturi	2	0	0	2	
Lake Pauri	2	2	0	4	
Lake Rotokauwau	12	2	0	14	
Lake Waiau	0	0	0	0	
Lake Waikato	0	0	48	48	
Lake Waipu	38	19	0	57	
Lake Westmere	6	2	0	8	
Lake Wiritoa	0	0	0	0	
Lower Ball Road	2	1	0	3	
Lower Taumaha Road	8	2	0	10	
Manaia Oxidation Ponds	0	0	0	0	
Milne's Lake	0	0	0	0	
Nowell's Lake	0	0	0	0	
Opunake Oxidation Ponds	0	0	0	0	
Opunaki Lake	0	0	6	6	
Patea Oxidation Ponds	30	11	0	41	
Ratana Oxidation Ponds	0	0	0	0	
Stratford Oxidation Ponds	13	5	0	18	
Waverly Oxidation Ponds	0	0	0	0	
Wellington					

Site	Males	Female	Unknown	Total
Barton's Lagoon	0	0	0	0
Carterton Sewage Ponds	17	17	0	34
Duncans Lagoon	21	13	0	34
Featherston Sewage Ponds	4	4	0	8
Kourarau Dam	2	2	0	4
Lake Omanu	28	28	0	56
Lake Omanuka	10	4	2	16

Lake Rotomahana	9	3	0	12
Lake Wairarapa -	110	200	80	390
Lake Wairarapa -	0	0	0	0
Lake Wairongomai Masterton Sewage Ponds	0 80	0 60	0 35	0 175
Otaki Sewage Ponds	97	126	0	223
O-Te-Pua Wetland	3	1	0	4
Pounui Lagoon	40	40	0	80
Pukepuke Lagoon	18	12	15	45
Smiths	19	15	0	34
Voss Lagoon	13	6	3	22
Waikanae Sewage Ponds	62	36	0	98
Waitawa Lake	0	0	0	0
Waiterere Beach Road	0	0	0	0

West Coast

Site	Males	Female	Unknown	Total
Barry Town Lagoon	0	0	0	0
Blaketown Lagoon	44	21	0	65
Hokitika Oxidation Ponds	19	10	0	29
Lake Brunner - Iveagh	1	1	0	2
Lake Brunner - Swan	14	6	0	20
Lake Ianthe	4	3	0	7
Lake Poerua	1	0	0	1
Lake Ryan	19	13	0	32
Mahinapua	1	1	0	2
NE Shore Lake Brunner	1	0	0	1
North Cobden Lagoon	3	2	0	5
Pheonix Meat Works	4	3	0	7
Runanga Oxidation Pond	16	8	0	24
South Cobden Lagoon	1	1	0	2

Appendix 4

Count site details

Region	Auc	ckland/Waikate)		
	Site	Map No	Grid Ref	Access Details	Ref No
	Beachlands	R11	775-874	North Beachlands Marina "Pine Harbour"	433
	Black Lake,	S13	913-189		378
	Caldwells Dam	R13	847-175	Through Andrew Caldwells Farm, past woolshed, see dam from top of hill. Farm is first on right (North) past Glen Murray Hall SH22	578
	Cambridge Oxy.	S15	243-642		400
	Cathcart	S12	910-370	From Mill Creek, left boat and walked McKenzie stopbank. Scanned Cathcart from McKenzie	436
	Chick's Pond	T13			391
	Clarks Bay	R12	665-540	Private	581
	David Saxton	R13	881-146		609
	Duck Creek -	T11	623-568	Access by road (Hikenai-Pauanui Rd 16acre "sanctuary" opp Tanners Sawmill. Small numbers present for last 6 years	437
	Finlayson Road	S12	038-333	From findlayson Road	376
	Firth of Thames	T12	312-400	From landing (Pipiroa Landing)	377
				Very popular shoveler counts	
	Fisher Pond	T13	324-225		390
	Francis's Pond				559
	Friedlanders				561
	Hahei Oxy.Pond	s T11	605-808		387
	Helensville Oxy.	Q10	393-038		370
	Helensville	Q10	400-010	From side of Mangakura Road	534
	Howarth	T13	490-030		397
	Huntly Oxy.	S13	023-055		395
	Karaka Lakes	Q10	264-092	woodhill Forest Block 7b. Note may be closed due to deer hunting. Access via gate immediately of Lake Kereta (marked no trespassing) thence 100m to locked forest gate, past Karaka Lake No. 1along Decon Road, thence next track left	535

Road, thence next track left

27

Kidds, Karaka R12 722-562 445 Kopuatai West T13 326-259 Checked most ponds from 446 Dagger Road to the Waikaka River along the side of the Piakp River. Lake Areare S14 045-905 406 Lake B S14 085-890 Through andrew Singers property 402 Lake C 082-895 403 S14 Via Andrew Hayes Lake D S14 072-894 404 Lake E S14 105-865 405 Lake Harihari R16 610-310 412 Lake Huiputea - S16 040-326 453 Lake Kimihia S13 040-112 394 Lake S14 060-715 454 Lake S15 053-610 407 Lake Ngaroto S15 109-575 Used walking track around 408 perimeter of Lake - viewing from all outcrops. Started from jetty finishing at rowing club approx 6km walk Lake Ohinewai S13 025-097 From Ohinewai Domain 384 Lake Pikopiko S14 035-910 401 Lake Pokorua R12 533-442 611 Awhiitu Peninsula. Private, scoped from private road end off Douglas Raod Lake S13 040-113 383 Access canal waikare-Rotokawau - boated length of lake until too shallow Lake Taharoa R16 625-360 By foot from Taharoa Village 410 Lake Waahi S13 980-030 from crossing, under haulage road 396 tunnell to Coalcorp plantings, to marae and back (includes bays and streams) Lake Waikare S13 060-175 From yacht club to refuge islands 380 then down lake to Rotokawau entry. Lake Whangape S13 900-137 from Shuggs Landing to SE Arm 385 to Swann Island to Tikotiko arm and back. Leighton's Lake Q10 310-113 542 Main Karaka 260 (sheet Q10) 261-095 Parked car in Wilson's Road (at 530 south end of Main Kareta Lake) Crossed private property of Geoff and Belinda Ward (025

along forest boundary

			933 729) to get to eastern edge of Woodhill Forest. Followed a well formed track (heading south) that runs along the western margins of the Kareta South Lakes (H2+3) and also the Main Karaka Lake.	
Mangere Water	R11	670-705	Due to major works at the Ponds access is limited to Perimeter Roads	371
Matarangi Oxy.	T10	495-933		386
Meremere	S12	940-301	Drive along Island Block Road Treatment pond on RHS when coming off SH1 500m from turnoff	598
Miranda	S12	162-438	South of Pukorokoro and Miranda Streams	467
Ngaruawahia	S14	005-931	Park in entrance to /ponds and walk approx 80 mtrs to ponds which are visible from the road	399
North Shore	R10	639-933	Along southern shore from plant to motorway box tunnel	369
Otorohanga	S16	050-345		409
Owera Oxy.	R10	605-102		368
Paeroa Oxy.	T13	455-215		413
Patetonga / Piak	o T13	323-230		389
Peter	S13	035-265		381
Pike's Pond				558
Ralph Road	S13	015-059	Ralphs Road	393
Rhyburns Lagoo	onS12	924-378	From creek, walked along stopbank	375
Seagrove	R12	678-555	Through private property walked the foreshore from Clarks Creek 3.5km West	548
Strakas Refuge	R10	613-162	From weir to opposite teal	366
Te Awamutu	S15	115-538	Walked perimeter	411
Te Kuiti Oxy.	S16	983-186		414
Tee Head Pond	T13	392-192	Awaiti Canal	392
Thames Oxy	T12	370-450		388
Tuakau Oxy.	R12	797-357	From internal roads round ponds off Friedlander Rd	374
Waikato Delta	R13	655-292	Hoods Landing. Waikato Delta to top of windy channel.	373
Wairewa Oxy.	R10	619-165	On foot from road entrance along stopbank	367

	Wattle Downs	R11	785-605		372
	Wellsford Oxy	Q09	487-425	From St1 used Ray McFaddens race to pond entrance - walked perimeter of ponds.	487
	Whangamarino	S13	995-265	Used boat from end Wattle Rd launched at Herlet's Hut, down Reo Stream, along Suttons causeway to Penninsula, then across country to scan by binoc to Lone Pine	476
	Whangapoa	T10	455-925	5 different points including inlets to Opitonui, Owera and Matarangi Stream	488
	Whitford	R11	743-859	cnr Potts and Clifton Rds - Ayrlies Pond owner Bev Conner	489
	Whitianga	T11	505-795	Via various farms and by boat	490
	Whitianga Oxy.	T11	510-820		379
	Whitney's Lake	S 13	929-165	From roof of Whitney family hut.	382
Region	Cer	ntral South Island			
	Site	Map No	Grid Ref	Access Details	Ref No
	All Day Bay	J42	438-526	Count from Waianakarua Beach Rd	77
	Bells Irrigation	J41	495-882	Ross Road off Ikiwai Tawai Road at Tawai.	519
	Bortons Settling	J41	358-895	Public road from SH 83 at Black Point.	518
	Devils Bridge	J41	480-722	Devils Bridge Road from Ardgown Road. Source of an Oamaru Creek tributary.	517
	Horseshoe	K38	762-553	Revised	70
	Normanby	J39	707-378	Count from beach dune with access from Normanby Rd off SH1	73
	Old Orari Lagoo	n K38	834-623	Count from beach dune north of Orari Rv mouth, Parke Rd	64
	Opihi Lagoon	K38	784-573	Count from stop bank through Milford hut settlement on Milford Lagoon Rd	69
	Opihi Lagoon	K38	794-585	Revised	67
	Opihi Lagoon	K38	779-569	Same as for Opihi Lagoon. From end of Connollys Rd and beach track head left up to macrocarpas parallel to lagoon	68
	Orari Lagoon	K38	827-617	Revised	65
	Otipua Wetland	J39	705-415	From walking track along hillside to south of wetland from carpark off SH1	72

J39	681-329	Count from access track parallel to beach from behind freezing works	75
J39	678-323	Carry on from site #175 along beach and count from beach	76
J39	703-369	Count from top of beach dune with access from Craigies Rd off SH1. Walk true right of lagoon to see entire wetland	74
	646-055	Off Myers Road	554
J39	715-415	Count from stopbank on true left of river with access from SH1 just before Saltwater Creek bridge travelling south	71
	703-466	From Timaru end behild works	555
K38	816-607	Revised	66
J40	640-100	2 counts necessary due to size. Count eastern half from roof of concrete hut on beach track. Western half fron Clay Rd opposite Waimate turn off from SH1	78
J40	645-086	Count from top of beach dunes open seaward side of lagoon. Access from Poingdestres Rd.	79
J39 ern			429
Map No	Grid Ref	Access Details	Ref No
V16	410-126	Access at Rabbit Bridge or Dam. Count from Kopuriki Bridge first (upstream and downstream). Good idea to do this area by Kayak and lower lake by motor boat.	12
V15	453-577	Access off Gregg Road.	7
U14	853-858	SH 2 Tauranga, turn rigth at Bethleham round-about into Bethleham Road, right into Westmorland Rise, and follow down to first wetland	550
V15	356-442	The outlet is used for sprinklers on the effluent ponds.	20
V15 V15	356-442 382-507		20 25
	J39 J39 J39 J39 K38 J40 J40 J39 ern Map No V16	J39 678-323 J39 703-369 J39 703-369 J39 715-415 J39 703-466 K38 816-607 J40 640-100 J40 645-086 J39 Grid Ref V16 410-126	to beach from behind freezing worksJ39678-323Carry on from site #175 along beach and count from beachJ39703-369Count from top of beach dune with access from Craigies Rd off SH1. Walk true right of Iagoon to see entire wetlandJ39703-369Count from top of beach dune with access from Craigies Rd off SH1. Walk true right of Iagoon to see entire wetlandJ39715-415Count from stopbank on true left of river with access from SH1 just before Saltwater Creek bridge travelling south 703-466J39715-415Counts necessary due to size. Count eastern half from roof of concrete hut on beach track. Western half from Clay Rd opposite Waimate turn off from SH1J40640-1002 counts from top of beach dunes open seaward side of lagoon. Access from Poingdestres Rd.J399StilMap NoGrid RefAccess DetailsV16410-126Access off Gregg Road.V15453-577Access off Gregg Road.U14853-858SH 2 Tauranga, turn righ at Bethleham round-about into Westmorland Rise, and follow

pond	3.

			•	
Kaituna Cut	V14	110-780	End of Ford Road	27
Kaituna Wildlife	U14	070-780	Access off Parr Road, where road takes a sharp right angle to the West.	9
Kawerau Road	V15	330-410	Kawera Road	26
Lake McLaren	U14	779-722		416
Matata Wildlife	V15	410-615	Access off SH 2. Can get good view from on top of sand dunes.	8
Poverty Bay	Y18	440-694	via Golf Club	575
Repongaere	Y18	345-780	Though John Tuhoe's property. Access track to ridge line which overlooks the lake. 4WD when dry.	18
Rerewhakaaitu	V16	160-170	Access off Brett Road or Ash Pit Road.	11
Rotoitipau Lake	V15	358-427	As coming from Rotorua to kawerau go through first set of traffic lights (offices go left big car park opposite) there is an overhead road with access to it off to right off SH34. Go over bridge and head towards river will need to phone 07-323-3456 to get to open green gate (Saftey Card No. 3395 exp 4/8/2010). From Norsk Skog Effluent Plant	23
Rotomahana	V16	110-200	Turn off Waimangu Road into Wairua Road then follow angler access signs to Lake.	10
Rotoroa Lake	V15	360-445	Is called pond 4 & is the pond before the outfall into the Tarawera River. First large pond come to when coming via Hogg Rd entrance.	19
Tamurenui Lake	V15	375-460	Access off SH 30.	24
Thornton	W15	518-583	Access off Thornton Road	532
Urupa Lake	V15	359-430	From Norske Skog Tasman Effluent Plant	22
Whakaki	X19	040-300	View from railway line. Eastern side viewed from Max Pakus or A Power? Access via 1st gate on left when traveling from Whakaki to Wairoa when you first reach the lake. Whakaki Farm Brownrig - Manager Wayne Feck Manager 06-838- 3998. Other access to the Eastern end can be through via Whakaki Trustees harold Naccimu.222	17

Ngarimu???

Brownrigg Manager Pane Hook 06-8377654. Trustee Paul Teaho 06-8384043. Permission on sign 06-8377901

				on sign 00-8577901	
Region	Hawke's Bay				
	Site	Map No	Grid Ref	Access Details	Ref No
	Clive East Road	v21	479-728	Estuary that starts at the end of old Ferry Road in Clive. There is a cycle path along the estuary	587
	Hatuma	V23	110-255	Access sign off Race Course Road by cattle stop (past race course)	529
	Horseshoe Lake	v22	310-360	Access off Mangarara Road. Stop at the gate that's sign posted for lake viewing point - walk along fence at top and walk towards lake for 5- 10m	579
	Hurimoana	V21	297-767	Access of Taihape Road. Second gate after cross the Ohiwa Stream. Follow farm track around base of hill. Gate is next to a sheep dip. Farm owners are Selwyn Dorward Alness Farm 644 Taihape Road, Hastings.	2
	Lagoon Farm	V21	425-827	Shallow wetlands by Lagoon Farm parralel to Prebensen Drive West of HW 2B	589
	Oingo Lake	V21	315-745		15
	Pirimu	U23	068-126	Access off Lake Road. Travel along high ridge Gate is the second? one back from the Lake Road intersection. John & Raymer? Barrett, Lake Station 478 Lake Road.	4
	Poukawa	V22	271-515	Access Settlement Road. Turn left at sign that says Private Access beyond this point. Travel down farm track until hit drain that enters Pokawa from South end. Can Launch boat/kayak here.	6
	Pump House	V21	431-830	Best access is from Tamatea Drive and walking down eastern side of drain.	14
	Roto O Kiwa	V22	232-475	At the end of Boundary Road turn left and follow farm track. Land is managed by Brownriggs. First pod is dry, other one is on the West side of the railway tracks.	3
	Runanga Lake	v21	427-860		16

Turfrey Swamp	V21	428-870	From SH2, 200m past Turfrey Rd by Napier airport. Best done early am to get light right.	507
Waitangi	V21	467-749	Off SH2, across Railway. Count from Railway embankment.	545
Westshore Pond	ls V21	433-846	Turn off SH 2 at Westshore on to Watchman Road. Count birds from causway.	13
Willow Dam	U23	085-205	Access off Nichols Road. Farm House Doug Mackie 852 Porongahau Road.	5

Nelson/Marlborough

Site	Мар No	Grid Ref	Access Details	Ref No
Aorere Estuary	M25	807-614	Road	309
Aorere	M25	814-602	Road	310
Aorere River	M25	824-593	Boat -Ruataniwha Inlet/Aorere Mouth	308
Balfour's Pond	P28	970-618	From road bridge	256
Bankhouse	O28	694-637	Canoe from south bank	268
Bell's Island	N27	249-907	On NE Pond + other ponds	284
Best Island	N27	233-896	From road. Corner besides estuary + bridges	285
Big Lagoon	P28	035-624	From 4WD Track	251
Carter's Pond	N27	174-845	With permission, downstream pond	290
Casey Road	P29	024-466	From road	248
Coastal Highway	N27	137-028	All ponds cut off by highway, especially freshwater (Easton's)one	292
Corder Pond	O27	367-968	From beside internal road	279
Duck Shooter's	P28	020-602	Top of terrace & Department of Conservation sign	255
Dune Lake,	M24	882-773	From vehicle track	313
Eastern Waimea	N27	275-868	From Whakatu Drive	280
Elterwater	P29	058-334	Gate/Hill past gravel stock pile, Mrs Sandall's front lawn	246
Ferrer Creek	N26	106-149	From both sides of Lodder Lane	299
Grove Arm	P27	862-927	From road	269
Grove Mill	P28	766-650	From behind winery	267
Grovetown	P28	916-695	From Crafar maimai, olive nursery to road side	263
Havelock Estuary	r P27	733-917	From vantage points from SH6	274
Island Lake,	M24	810-772	From vehicle track	314

Kaihoka Lakes	M24	756-726		317
Kenepuru Head	P27	044-035		271
Kidney Ponds	P28	042-611	From 4WD Track	253
Kumaras/Oxidat	i N26	125-119	From end of Staples St through eastuary to east of ponds down to coastal area	297
Kumera Estuary	N26		Walk down Northern boundary of Phil Peters horse paddock to get accurate count of birds between Kumueras carpark and oxidation pond carpark	501
Lake Grassmere	P29	095-415	SH 1 Clifford Bay Farm gate	247
Lake Jasper	P29	912-487	From vehicle halfway along lake	249
Lake Otuhie	M25	603-575		319
Lake Rotoiti	O31	588-677		245
Lake Rotorua	O31	583-663	Brian Seddon on both sides of lake	244
Lower Opawa				257
Lower Pelorus				275
Lower Waimea	N27	218-915	From Rough Island and O'Connors and out to boat ramp on Rabbit Island	282
Mahikipawa	P27	795-905	Boat	270
Mangarakau				318
Maori Is	P28	914-696	Drive along Maori Island Rd	262
Maori Lookout	P28	020-603		252
Mapua	N27	183-938	Grossis Point Reserve to Noman's Island	289
Mapua School	n27	177-955	Park at Mapua school - pond immediately behind school	590
Marahau	N26	108-235	High tide roosts at mouth of Marahau	302
Marlborough	P28	828-631	From Lake View Rd	266
Mississippi	P28	969-647	From True LH Stopbank	259
Motueka River	N26	115-138	From west bank road and from Kaiteriteri Road	298
Motueka	N26	123-102	From Motueka Quay only	296
Motupipi Inlet	N25	961-407	Boat - Mouth and estuary of Motupipi.River. On Foot at grid ref	304
Moutere Inlet	N27	141-022	From vehicle, especially at head and beside island	291
Mouth of	N27	197-921	From Hunter Brown Reserve and Equestrian Road	287

Neiman's Creek	N27	234-890	From track leading from corner of Lansdowne Rd and from Best Island road corner	281
North Wairau	P28	981-668	From Department of Conservation track beside large pines	261
Otarawao	O26	675-180	Ask Jeremy Foley	272
Otuwhero	N26	097-213	In estuary from Marahau Road	301
Oxidation Ponds	P28	969-632	All ponds including PPCS	258
Pakawau	M25	833-688	Road	311
Para	P28	898-780	By canoe from new pond outlet to Boat Point and Mackels & return	265
Parapara Inlet	M25	833-543	Road	525
Parapara Inlet	M25	832-526	Road	306
Pearl Creek	N27	210-904	End of Cotterel's Rd	283
Port Motueka	N27	113-080	High tide roost from York Park looking towards Wharf Rd	295
Puponga	M24	875-758	Road	312
Riverside Pond	N27			293
Riwaka River	N26	100-159	High tide roosts from Kaiteriteri Road	300
Robinson's	P25	785-434	D'Urville Island	273
Rough Island	N27	208-911	Old Waimea R channel to west	288
Saxton Field	N27	281-867	Off Station Road	513
Takaka River	N25	933-431	Boat - Mouth and estuary of Takaka River from Rangitaeata to Waitapu Estuary	305
Taylor Dam	P28	877-589	Flushed lake edges	264
Te Aropipi	P28	996-652	From Boulder Bank, near Waverley wreck	254
Traverse	N27	204-928	From bridge and drive along road on Southern side	286
Triangle Lake	M24	883-768	From East	315
Upper Lagoon	P28	977-633	From Harding's Rd and walkway	250
Upper Moutere	N27	107-901	Various locations	294
Wainui Inlet				303
Wairau Estuary				260
Wakapuaka	027	465-034	From Maori Pa Rd	276
Wakapuaka	027	377-007	From northern access road	277
Wakapuaka Pon	d O27	375-990	Sewerside Drive and adjacent estuary	278

	Westhaven	M24	741-710	Ferguson's Letterbox	316
Region		rth Canterbury			
	Site	Map No	Grid Ref	Access Details	Ref No
	Bromley Sewage	e M35	870-415	Drove and walked around pond. 6 ponds in all.	131
	Cheviot Settling	O33	315-216		556
	Coopers Lagoon	M37	540-044	Viewed from McEvedys Road, then drove along beach side to top of lagoon in order to cover all bays.	205
	Greenpark Sands	s M36	672-152	From Eeglens? At Wolfs Road to Halswell River mouth. NB covers two Maps M36 & M37, E672 to 756, N152 to 210	417
	Harts Creek	M36	578-130	Along boardwalk North to South + use of hide. Access off Timber Yard Road	133
	Lake Ellsmere -	M36	820-130	Parked vehicle at both ends and walked along old rail enbankment.	514
	Lake Forsyth	M36	920-120	Started from top end of bay near Kinlock? Homestead; round bay to little river; through rushes & swamp & willows along eastern embankment to settlement and to outlet.	130
	St Annes	O33	253-320	Walked around the North Side from the entrance to Rentoul Park, to a point where the Western end of the water could be seen. Southern side not walked as ewes lambing.	203
	Styx Mill Reserv	7eM35	782-489	Styx Reserve Birds on all 3 ponds. Access via public walkway off Styx Mill road.	585
	The Sister	O32	306-347	Walked around Southern end of main pond to be able to see all of thewater area. NB the pond on the North side of the Sisters Rd alongside the entrance to the main pond was viewed from the road.	204
	Woodend Lagoo	n M35	860-645	Gladstone Road, then walk 400m to lagoon. NB Cannot walk around shore.	132
Region	Nor	rthland			
	Site	Map No	Grid Ref	Access Details	Ref No
	Ararua	Q08	152-707	12.4 km on Ararua Rd from SH12. 10 Ha irrigation lake onedge of road Jackson's prepoerty.	428
	Aupouri Forest	N03		Travelled 5km North of Lake	153

			Bullrush to un named lake . Situated in D.O.C RESERVE. Just North of Swan Lake.The Greid ref for this sis wrong	
Aupouri Forest	NO3	051-072	Access on foot at end of Road	152
Borrowcut	QO6	026-021	Turn left off State Highway 1 next to Hikurangi and follow Jordan Valley Rd until the Wairua River bridge is reached . Cross bridge and turn right then follow stopbank Rd until wetland is reached on the right hand side.	155
Dargaville	PO7	091-085	Turn left off State Highway 14 just over bridge prior to entering Dargaville. Follow road to pondes.	147
Doug Donaldson	n Q08	381-595	Farm track past Burnt? 1/2 round shed off Ranganui Road off Oneriri Road Kaiwaka. Farm for sale. Doug Donaldson 09-431- 2228	580
Flaxmill	PO7	089-087	Located off Waihue Rd, Northwest of Dargaville (5km). Observed from town end (Southern Pond)	533
Glinks Gully	P08	886-691	In gully on left approx. 250m down Glinks Road	599
Greenheart	P07	062-004	End of Bob Taylor Rd and walk in	586
Hikurangi	Q06	026-021	Turn left into oxidation ponds off Jordan Valley road from state Highway 1 near Hikurangi. Ponds situated at the end of the raceway.	138
Hokianga	O05	563-428	Short drive from township. (Western side of bight) Clear. Bino observation.(7x50)The grid ref for this site was wrong think I have corrected it?? (MM)	143
Kaikohe	PO5	050-083	Take TePua road off state highway 1. The whole lake has a road in close proximity to the lakes periphery. Bordering landowners are very helpful.	142
kaikohe	P05	853-415	Accessed of Cumbers Road, South of Kaikohe on Mangakahia Road.	503
Kaitaia	O04	316-768	303 Bonnett Road	608
Kaiwaka Rail	Q08	381-596	Off Ranganui Road (past	602

			woolshed) new manager is Brett Best 021956-676	
Karikari	O03	446-036	Inland Road Karikari through recycling depot	606
Kauri Dairy	Q06	018-029	Access is via Dairy farm raceway prior to Dairy Company entrance when heading North. Follow race until settling pond is reached.	139
Kawakawa	P05	062-448	Off Mill Road near Kawakawa on SH1	504
KeriKeri	PO5	004-060	Access is via Te Wairoa Rd near Haruru Falls.Check Topo for details.	150
Lake Manuwai	P04	893-691		531
Lake Omapere	P05	819-493	6 km North of Ohaewai on SH 1	426
Lake Ora	Q06	011-027	Able to walk around lake. Lake area approx 7 acres.	506
Lake Owhareiti	P05	964-455	Accessed off Ludbrook Road off SH 1 at Pakaraka	425
Mangawhai	R08	521-680	The sanctuary gated subdivision wetlands and ponds off Robert Hastie Drive	594
Marua	QO6	035-025	Private irrigation dam. Access through farm.	141
Matakohe	QO8	065-014	Turn right off State Highway 12 when heading to Ruawai into Oparakau Rd. Follow Rd till Ball Rd is reached . Follow Ball Rd, then take the first left into Murphy Rd. Irrigation dam is 12 Hectares in size on private property.	149
Mimiwhangata	Q06	403-103		502
Ngunguru	Q06	465-183	Off Waiotoi Road on LHS long driveway opposite No. 3132 Ponds tucked into hill	607
Opahi Swamp	P06	038-335	Off Motatau Road near Maromaku from SH1	505
Port Marsden	Q07	418-920	3.9km on right from Marsden point roundabout on SH15A opposite Development gravel site Access through farm gate then Ta5ranaki gate.	595
Pouto Peninsula	QO9	135-387	Turn right just before road bridge on Pouto road. Bridge is approx 2.5km before the end of the road.Follow road until Lake is sighted on the right hand side.	144

Pouto Peninsula	PO9	042-042	Turn right off Pouto Peninsula onto Ari Ari Rd, follow road until the first t rack on the left is encountered. Follow track until lake is spotted.	146
Pouto Peninsula	PO9	004-049	45 KMS from Dargaville on Pouto Rd. Lake is visual from road on right hand side heading South.	148
Pouto Peninsula	QO9	014-038	Same as Lake Rotokawau except lake is on the left hand side of the road as one proceeds.	145
Rawene	O05	564-432	393 Rawene Road Private Pond off Rawene Road between oxidation pond and hospital	613
Rawene Wetland	O05	566-408	Off Rawene Rd park in old siding 1.5km up Rawene Road on RHS. Walk into plantation forest to view wetland	593
Red Hill	R08		Off Red Hill Cemetry Road on Leith McKenzie property	427
Ruakaka			Ponds off Imovale Road	424
Smiths	Q06	214-222	Private Farm Race Leading from Tanekaha Road, Off Jordan Valley Road	552
Souther	P05	908-595	Access on foot from Wiroa Road Past Kerikeri Airport.	415
Taipa Marsh	O04	514-884	242 Taipa View Road	604
Taipa Oxidation	O04	524-891	Off Taipa Orruru Road	605
Waipu	Q09	040-078	Situated near township. The grid ref for this site is wrong	135
Waipu	Q08	432-794	120 Nova Scotia Drive, Fontera supplier #11742. Take farm track to the right follow the river for 1km then turn left onto farm track heading into dune scrub on hill	596
Wairua wetlands	Q06	206-203	F&G and DoC sign on swamp Road just past Ballance Fert Silo on LHS Road	592
Waitangi	PO5	003-064	Check topo for access via KeriKeri township.	151
Waro Lake	Q06	274-230	Go into Hikurangi township, drive past recycling/rubbish station down side road (east of main road). Lake at end of side road.	570
Wellsford	Q09	487-425	First turn right off State Highway 1 past Golf Course.Oxidation ponds situated at end of road.	134

	Whakapara River	r Q06	024-027	Access off state highway 1 where the road crosses the Whakapara river. Follow Southern river bank.	140
	Whangarei	QO7	005-030	Aprox 1km down RewaRewa Rd off State Highway 1 when entering Whangarei. Easy access from road edge through gates. District Council owned property.	154
Region	Ota Site	go Map No	Grid Ref	Access Details	Ref No
	Balclutha	H46	576-362	Behind Nash Park. Accross (NW) from Balclutha township	584
	Balclutha	H46	583-334	Through gateof sewage pond turn right approximately 250m to point where all of the pond can be seen.	163
	Big Boggy Burn	F9	827-241	Counting point from 20m above trail, on hill @ 300m from lake. Plus count where possible on North side of wetland	583
	Big Boggy				202
	Blakelys Dam	H42	783-568	#188 off Gimmerburn/ Waipata Rd. Geoff Winmall new owner 0274380647	188
	Blueskin Bay			Viewed from vantage point approximately 500m past railway on rout to Warrinton?	173
	Borrow Pits	I45	912-677	View from main road	569
	Camerons Dam	H41	650-750	Drive up Hills creek Road off Oturehua Road through the Ida Valley turn left into McKnight Road it is right beside the road. (Please check grid reference as this was guess from instructions and Google Earth)	600
	Carr's Oxbow	H42	736-445	From gate 1/2 way down hill on Pateroa - Puketoi Road LHS	423
	Creamery RD	H42	803-543	From Creamery Road	183
	Diamond Lake	E40	446-981	Old day use picnic area midway off Gly/Paradise RoaD NE end.	192
	Duffys Lane			Drive along fence line from Duffys lane to end of willow view driveway	182
	Finegand WR	H46	586-631	Walked flood bank on SW bank	164
	Flood Free				165
	Frankton Arm	F41	737-668	Kawarau Falls Motor camp pier south side at outlet	191
	Glenorchy	E41	461-860	Elevated above lagoons midway	194

			on road eastern shore	
Hawksbury	j43	321-146	Waikouaiti - Walked along the stop bank in the centre of Hawksbury Lagoon	176
Hoopers Inlet	I44	290-800	Glassed area from Kohuka (outlet) to Hoopers Inlet Road along Hoopers inlet Road to Allans Beech Road, and along road to Murray Farm Point?	171
Inch Clutha	H46	592-345	Drove along road next to main ponds	161
Kaikorai			From standing next to bridge on main road.	169
Kaitangita	H46	663-300	From Road	159
Kidds Rd			Standing on Southern side of pond	180
Kirkpatrick	E41	614-665	Outlet North end of lake	189
Kogans Bridge				181
Lake Dunstan				197
Lake Dunstan	G41	170-801	Gilmoree Rd off SH6. Drive to end of road through gate walk up hill to get some elevation for glasing	582
Lake Hayes	F41	802-725	Bendmeer Reserve and Aslo counted GR 797-737 Mill creek confluence reserve north shore	190
Lake Johnson	F41	736-695	Elevated position above lake on east shore	196
Lake Tuakitoto	H46	647-379	Stationary from anglers access gate at NE corner of main lake	158
Lake Waihola	H45	855-620	From Titi Road (GR 855-620).	166
Lake Waipori	H45	852-677	From Bert O'Briens front lawn	168
Lone Pine	I42	080-357	Off Golden Point Road?	547
Mathias Dam	H42	840-500	Access through Anglers Access point off Patearoa - Waipiata Road. From hill behind shooters hut.	184
Matukituki Vall	ey			200
McSkimmings	h41	657-803		571
Merton Arm			Walked 3/4 length of estuary along SH1	174
Middlemarch Minaret Station			From access road.	179 199
Moke Lake	E41	612-685	Elevated point off track SE corner	195
Old River	H46	647-258	Walked NW side from Sth to	160

			The mouth of clauna	
Paddock Bay				198
Palmerston	J43	325-235	Walked length of pond (West Shore) adjacent to Horse Range road	178
Papanui Inlet	J44	310-820	Glassed from Inakays? Road over entrance area, then along Cape Saunders? Road, Papanui Inlet Road to Dicks? Road, then along edge of inlet to cribs.	172
Patersons Dam	H42			564
Prison	H45	789-532	Oxidation ponds can be seen off Back Road	597
Puerua River	H46	639-244	Turn off Kaka Point Road down farm track to the fishing hunts at river mouth	615
Ranfurly Sewag	ge H42	823-591	Behind Ranfurly Township	187
Reid Lake	E40	455-947	Along high terrace, east side midway?	193
Rutherfords	H42	863-578	Off Waipata - Naseby Road. From dam wall at SW corner	186
Sinclair Wetlan	d H45	835-645	From Road to SW at top of the hill (GR 835-645) and from boat ramp	167
Stirling Oxidati	onH45	621-342	From gravel Road at GR H46 621 342	162
Stoney Ck			walked along the Southern Shore	177
Styx	H43	698-270	Off the upper Taieri - Paerau Road	572
Taieri Lake	H42	894-548	From high ground at GR H42 895-545	185
Taieri Mouth	I45	925-559	Off Akatore Rd, Behind Taieri Mouth School	588
Takitakitoa	I45	916-626	Off Takitakitoa Road - access true left bund wall	601
Tomahawk	I44	191-755	Glassed area from Tomahawk Road	170
Tomahawk	I44	198-656	From behind hall and Northern carpark and track	365
Waikouaiti	I43	270-076	Counted birds by standing on the north shore	175
Wanaka				201
	outhland			
Site Acton Downs	Map No E44	Grid Ref 453-994	Access Details Adjacent Acton Downs Homestead	Ref No 98

Nth mouth of Clutha

Big Lagoon	E46	530-455	Through Tony Riegers property	543
City Lagoon	E47	520-095		523
Daffodil Bay	E47	487-048	From Sandy Point track to Daffodil Bay - walking track to North and grassed area to West.	568
Dawson City	D43	107-157	Via Wilderness Road	106
Gore Oxidation	F45	962-464	Located on southern outskirts of Gore	93
Invercargill City	E47	524-095	From Bluff Rd, on new walking track	538
Invercargill	E46	520-100	Via city tip	102
Lake Murihiku	E46	457-120	Via Mark Sutton's paddock	103
Lake Te Anau	D43	944-163		521
Lake Te Anau	D43	955-163	Shoreline adjacent Te Anau Golf Course	105
Little Lake	F47	770-965	Via eastern end Lake Waituna	92
Lumsden	E44	552-857	Located via .5km SW of Lumsden via NS Transport access road	96
Mataura	F46	896-348	Located I km south of Mataura on true right of Mataura River	94
Outlet Area	D43	015-135	Via public right of way though O. Buckinghem farm.	107
Peter Menlove's	E44	523-761	At Caroline adjacent State Highway 6	97
Riversdale	F44	760-723	Located on Dunn and Cody Road 3kms west of Riversdale	95
Ryan's Pond	E44	379-780	Via Castle Downs Road	99
Te Anau	D43	982-207	Adjacent left bank lower Upukeroa River	104
Waimatuku	E46	375-173	Adjacent mouth of Waimatuku Stream	100
Wallacetown	E46 anaki	482-187	Adjacent Makarewa Stream	101
			Assess Details	
Site Eltham	Map No Q20	Grid Ref 225-953	Access Details	Ref No 576
			Southern side of Manutahi Raod	
Geary Road	Q21	299-678	at the Geary Road corner. Go into paddock on LHS of lake	45
Hawera	Q21	189-762	Off Fairfield Road off SH3 or Manawapou Road	41
Hawken's	R22	536-503	Off the end of Hawken Road, follow track round to the right and along fence line. Climp to top of highest mound.	52

Ihupuku Road	R22	522-557	Ihupuku Raod opposite the end of Lennox Road	50
Julian's Lake	P21	870-902	Off SH45 just north of Watino Road	40
Kaitoke Lake	R22	871-360	Kaitoke Road. From Pritchard property, top of farm track	56
Lake Grassmere	S 22	929-333	SH3, From drive way track shown on topomap	60
Lake Herengawe	e R22	503-555	From Ihupuku Road	49
Lake Kohata	R22	876-350	Kaitoke Road. Access track from road	57
Lake Marahau	R22	656-497	Waitotara. Marahau Road, 'Marahau'. Follow tracks to southern and northern ends of lake	54
Lake Oturi	Q22	490-572	On RHS of Waverley Beach Road heading toward the sea. Entry on lake front (drives bird to far side of lake), then enter Dairy No.90, go into left hand paddock at the second set of gates (the one with a single pin tree in it), go to far bottom corner of paddock, across stile, out on boardwalk to maimai	e
Lake Pauri	R22	895-343	Pauri Road. At east end of lak from road	e, 59
Lake Ratapiko	Q19	248-213	Ratapiko Rd	537
Lake Rotokauwa 61	u	S22	940-326	SH3 Ken McDowall's place
Lake Waiau	R22	540-548	Off Ihupuku Road, walk from southern end half way up the north-western side	51
Lake Waikato	R22	628-513	Russell Road, stables entrance. Roger Handley 3074 SH3 to access Northern end of lake follow race.	53
Lake Waipu	S23	940-269	Rangatahi Road. Through gate with railway irons down to bel- woolshed	
Lake Westmere	R22	810-436	Rapanui Road. Enter at Westmere Refuge sign	55
Lake Wiritoa	R22	884-346	SH3&Kaitoke Road. North an accessed from Campbell's property (SH3), view points als ski club and Scoutlands	
Lower Ball Road	1 Q21	305-664	Up farm race by cowshed and onto gravel track to centre of cresent shaped lake	46
Lower Taumaha	Q21	278-697	Through gate on RHS near low	ver 44

				end of lower Taumaha Road, Manutahi	
	Manaia	P21	062-803	At the end of Sutherland road	612
	Milne's Lake	Q21	208-757	Left hand lake at the end of Nowell Road off Manawapou Road Hawera	43
	Nowell's Lake	Q21	204-760	Right hand lake at the end of Nowell Road off Manawapou Raod, Hawera	42
	Opunake	p20	817-953	Off SH 45	574
	Opunaki Lake	P20	842-938	?	603
	Patea Oxidation	Q22	372-590	From gate on Motor Camp Road	536
	Ratana	S23	949-272	Rangatahi Road, 2 ponds	62
	Spence Road	Q21	325-652	RHS by old dairy shed. Park by shed and walk across concrete crossing and then left to centre of cresent shaped lake	47
	Stratford	Q20	224-061	Victoria Road Stratford	577
	Waverly	Q22	492-583	Turn right over railway line 700m down Waverly Beach Road from Waverly.	546
l	Wel	lington			
	Site	Map No	Grid Ref	Access Details	Ref No
	Barton's Lagoon	S27	041-018	Form Featherston via Murphy's Line and Lake Domain Road. Barton's Lagoon is immediately north of the toilet block situated under pine trees at Lake Domain, it is immediately west of the adjacent count sites at Lake Domain wetland.	526
	Carterton	S26	203-154	Turn off SH 2 onto Dalefield Road. Entrance to sewage ponds is sign posted.	497
	Duncans Lagoon	S24	232-966	Owner: William Duncan 0274431998	232
	Featherston	S27	077-949	Turn off State Highway 53 onto Donald Street and then turn right onto Viles Road. Entrance to sewage ponds is the first turn on the left along Viles Road.	528
	Foxton 3	S24	014-838		495
	Foxton 4	S24	014-845	Nigel Sexton 06-329-9797. turn off main road by water tank drive along farm track as far as possible Gap between 3 & 4 on left.	562

			06-329-9797	
Kaikokopu Lake	s S24	022-898	Owner Charlie Pederson, Access via Himitangi Beach Road 404. Combination Lock 1310	566
Kourarau Dam	T27	371-093	From Gladstone via Tupurupuru Te Wharau Road	243
Lake Domain	S27	044-012	From Featherston via Murphy's Line and Lake Domain Road. To avoid any confusion the count site is not the Lake Domain Lagoon but the wetland immediately adjacent to Simmonds Lagoon at the far eastern boundary of Lake Domain.	238
Lake Koputara	S24	018-869	Owner: Tom Willis 06 327 7397	228
Lake Omanu	S24	009-816	Owner: Wellington Fish and Game	229
Lake Omanuka	S24	077-949	Owner: Cameron McKelvie 06 324 8526	226
Lake Pukekura	S24	140-816	Contact: Richard and/or Geoff George, 06 363 8576	230
Lake	S25	945-635	Off Hokio Beach.	235
Lake Rotowhero	\$23	087-165	Owner: Jim McDonald 06 327 5566	225
Lake Wairarapa	S27	041-014	From Featherston via Murphy's Line and Lake Domain Road. Count site is immediately infront of the stand of Radiata Pine at Lake Domain camping ground.	239
Lake Wairarapa	S27	004-940	Off Parera Road then along the stop bank on the south side of the Oporua Spillway. Count is made from the end of the stop bank.	241
Lake Wairarapa	S27	039-990	From Featherston via SH53 and Diversion Road, then access property of Jane Gillett to the mouth of the Otakura Stream.	240
Lake Wairarapa	S27	935-964	From Featherston via Western Lake Road. Count is made from the road side adjacent to the	242
Lake	S25	910-528	From Main Street in Otaki, turn onto Te Rauparaha Street, and continue along Convent Road, and then past the Otaki Golf Course onto Wairongomai Road. The Lake lies to the west of the end of Wairongomai Road across farm land.	234
Lakeview Farm	S25	985-668	Turn off Hokio Beach Road onto	236

			Moutere Road. Farm managers residence is at the end of Moutere Road, from this point lagoon can be reached via farm tracks. Contact Lindsay or Wendy Smitt, farm managers.	
Masterton	T26	355-202	Entrance to sewage ponds is sign posted on Manaia Road just south of intersection with Homebush Road.	496
Matthews Lagoon	nS27	003-913	Turn off Kahutara Road onto Parera Road. From Parera Road walk down the access track to the edge of Matthews Lagoon and then follow the eastern shore of the lagoon south past to row of poplars until a clear view of the lagoon can be obtained.	498
Middle Lake	S24	016-868	This Lake is Between Koputara and House Lake	565
Otaki Sewage	S25	902-473	Turn off SH 1 onto Riverbank Road, the entrance to the sewage ponds is signposted.	500
O-Te-Pua	S25	938-498	Turn Off Statehighway 1 just before reaching the Forest Lakes Road turn-off on the left heading north. Contact landowner Graham Booth to arrange access (04 476 9603 or 06 364 5584)	527
Pounui Lagoon	R28	878-803	Turn off Western Lake Road and travel along the stop bank that forms the northern shore of Lake Onoke.	499
Pukepuke Lagoon	nS24	024-936	Dept Conservation, PNth, 06 350 9700	227
Smiths	S23	101-021		494
Voss Lagoon	S24	215-843	Owner: Max Voss 06 329 6835	231
Waikanae	R26	827-377	Off State Highway 1, via Moana Road, turn left at Waikanae Bowling Club onto Ono Huiawa Street, then onto Field Way and William Street, turn left off William Street onto Rutherford Drive, entrance to Sewage Treatment Plant is at the end of Rutherford Drive, contact Kapiti Coast District Council on 04- 9045700 to arrang entry.	233
Waitawa Lake	S25	935-513	Off Forest Lakes Road	567
Waiterere Beach		985-682	Via the McKay property off Waiterere Beach Road	237
Wes	st Coast			

West Coast

Site	Мар No	Grid Ref	Access Details	Ref No
Barry Town	k31	710-887	Drive down race on George Coutts (ph: 7311805) farm Count lagoon and small pond adjacent - take kayak to ensure small pond viewed adequately.	573
Blaketown	J32	615-594	Count from Raleigh street and from Floodwall pump station	122
Hokitika	J32	492-241	View from road.	516
Lake Brunner -	K32	857-419	Boat 150m from shore along western shores of bay to end of Stormy Point	127
Lake Brunner -	K32	854-448	Count via centre of Lagoon looking to both edges.	431
Lake Ianthe	I34	160-920	Motor from jetty across lake to Raupo then anticlockwise around lake edge (150m off shore) 100m down outlet also.	120
Lake Poerua	K32	865-315	Boatramp to lake outlet 150m offshore then down middle of lower lake to outlet stream.	129
Lake Rotokino	I34	010-800	Up outlet creek then into western arm of lake. Count from outlet of that lake. Around southern lake edge 150m off shore to White heron lagoon. Then go into arm with hut at the end. (SW corner)	121
Lake Ryan	J31	625-629	Counted from access road to farm and from main road to Pt Elizabeth.	124
Mahinapua	J33	385-214	Anticlockwise around lake 100m off shore - up mirror creek 100m and down lake outlet 200m.	430
NE Shore Lake	K32	855-465	Start at yacht club ramp travel around Molloy, Howitt and Pah Bays 150m from edge. Stop at entrance to Iveagh Bay (separate count /survey line).	432
North Cobden	J31	620-614	Counted from tiphead road then from Jellyman Park for northern end.	125
Pheonix Meat	K32	763-579	Counted from dumping platform just through gate	128
Runanga	J31	661-672	Off Bathhouse Road to oxidation pond outlet.	123
South Cobden	J31	620-613	Off stopbank along road edge	126