# A trend count of Kuruwhengi, the New Zealand Shoveler Duck - 2021

By Matthew M<sup>c</sup>Dougall Fish and Game New Zealand, Eastern Region, Private Bag 3010 Rotorua New Zealand.

1 September 2021



Photo: Eben Herbert

## Contents

SUMMARY	1
INTRODUCTION	1
METHOD	2
Survey Design	2
STUDY SITE	
Analysis	
RESULTS	
SITES	
COUNT SPREAD	
MALE FEMALE RATIOS	
DISCUSSION	14
COUNT RESULTS	
SITES	14
SEX RATIOS	
COUNT DATEANALYSIS TECHNIQUE	
CONCLUSION AND RECOMMENDATIONS	
ACKNOWLEDGMENTS	
REFERENCES	
APPENDIX 1	18
HIERARCHICAL MODEL OF LONG TERM COUNT	18
APPENDIX 2	19
SHOVELER AND GREY TEAL COUNTS BY REGION AND YEAR	19
APPENDIX 3	22
Shoveler Counts Survey Sheet	22
APPENDIX 4	23
2021 COUNT DETAILS	23
APPENDIX 5	30
COUNT SITE DETAILS	30
APPENDIX 6	54
SITES COUNTED EACH YEAR	54
TABLE 1. RELATIVE SUPPORT OF THE LINEAR MODEL (GLM) CF. THE SINE MODEL. THE DELTA AIO	Cc
INDICATES BOTH THESE MODELS ARE <2 UNITS FROM THE NULL MODEL	
TABLE 2. MALE: FEMALE RATIO BY YEAR	
TABLE 3. NUMBER OF SITES COUNTED BY YEAR AND REGION	
Table 4 Shoveler and grey teal counts for the last seven years (2015–2021) by region (previous years are in Appendix 2)	
TABLE 5. COUNT DATA 2000 - 2004.	
TABLE 6. SITES COUNTED BY REGION EACH YEAR FOR 22 YEARS	
Decree 1 Ton 1 1000 2010 T	
FIGURE 1. TOTAL NATIONAL SHOVELER DUCK HARVEST (MEAN ± 95% CI) 1993–2019. THE LEAST SQUARES ESTIMATE IS SHOWN AS THE PED SQUID LINE	2

FIGURE 2. SHOVELER COUNT LOCATIONS (RED DOTS). BLACK LINES ARE REGIONAL FISH AND GAME	
BOUNDARIES	4
FIGURE 3. PERCENTAGE ANNUAL CHANGE IN SHOVELER COUNT (RED POINT ESTIMATES $\pm 95\%$ BCI).	
BLUE LINE IS PERCENTAGE CHANGE OVER THE 22 YEARS (±95% BCI; <i>N</i> =240)	$\epsilon$
FIGURE 4. TOTAL SHOVELER COUNT (BLUE DOTS) OF THE SITES THAT HAVE BEEN COUNTED FOR ALL 22	
YEARS ( $N=75$ ). THE LINEAR MODEL (BLACK SOLID LINE) AND THE RED SINE MODEL WERE A	
SIMILAR FIT TO THE NULL MODEL.	7

## **Summary**

Fish and Game New Zealand conducted a national count of kuruwhengi, shoveler duck (*Anas rhynchotis*) on 9<sup>th</sup> August 2021. This is the 22<sup>nd</sup> annual count (2000 – 2021) to monitor change in the New Zealand population. Count day coincided with a strong, cold southerly, storm across the country. For those surveyors that ventured out, many reported difficult counting conditions. These poor conditions may partly account for the lower-than-normal total count. A total of 10,436 shoveler duck were counted at 244 sites (cf. 2020, 11,325 shoveler at 240 sites). This was the lowest total count since 2010.

Population change was examined using two methods (1) a variant of the Route Regression method (Geissler and Sauer, 1990) and, (2) totals from 75 sites that have been counted each year for the 22 years.

Over the 22 years the population at the sites counted appears to be stable, (percentage change =-0.2%; 95% Bayesian Credible Interval (BCI) -1.2 – 0.8; n=242 $^{1}$ ). Short term (2020-2021) indicates the population has decrease (mean=-17.7%; -33 – 1.2, 95% BCI; n=228). The 2021 total count for sites that have been counted every year (n=75) was 16% below the average (period 2000 – 2019) but was similar to last year's count (5,297 cf. 5,201 in 2020). The long-term trend at these 75 sites indicates no linear change over the last 22 years ( $\beta_{yr}$ =70.38, t=1.45, t=0.163).

Sex ratios were examined using a chi-squared test. Males were significantly more numerous (P<0.0001) with a ratio of 1.69 males to female. This sex imbalance is consistent with counts in previous years (1.58 males to females).

Total grey teal counts were down 67% on the average grey teal count for the period 2004–2020.

Count sites were not randomly selected so inference about national shoveler populations is left to the reader. In future staff are encouraged to record shoveler habitat (name and grid reference; i.e. where shoveler are observed). This data could form the basis for a shoveler habitat database to improve survey design.

A list of sites counted each year has been included in the Appendix, surveyor coordinators are asked to review the list and try and ensure that these sites are counted in 2022.

#### Introduction

The effective monitoring of game birds has been set as a high priority by the New Zealand Game Bird Research Committee. As part of achieving this goal it was proposed to monitor shoveler duck within a national framework (Rodway, 1999).

The proposal to monitor shoveler nationally stemmed from the observation that this species is very mobile and tends to disperse nationally (Williams, 1981a, Caithness et al., 2002, Sutton et al., 2002). This compares with other game species in New Zealand such as the mallard (Balham and Miers, 1959, McDougall, 2012) or the

<sup>1</sup> With the 95% credible interval there is a 95% chance that the true estimate lies within the interval, whereas 95% confidence limit is a random variable (LINK, W. A. & BARKER, R. J. 2010. *Bayesian Inference with ecological applications*, London, Elserier. whereby if the sampling were repeated numerous times 95% of these confidence intervals would encompass the true mean (MCCARTHY, M. A. 2007. *Bayesian Methods for Ecology*, New York, Cambridge University Press.).

paradise shelduck (Williams, 1981b, Barker, 1990) which are more sedentary. Since 2004 grey teal have also been counted to provide data on population trends.

The shoveler duck does not make up a large component of the national hunter bag. Nevertheless, there has been a decrease in harvest since the hunter survey started in 1993 (Figure 1), which is consistent with other species such as the mallard (McDougall, 2020). However, unlike the decrease in mallard harvest, which can be explained by a corresponding decrease in annual hours hunting waterfowl (P<0.0001), the decrease in shoveler appears to have little to do with decreasing hours hunting waterfowl (P=0.1) and more to do with a year effect (P<0.0001), or some corresponding change over time such as decreasing daily bag limits/ change in hunter behaviour/ movement away from hunted areas etc.

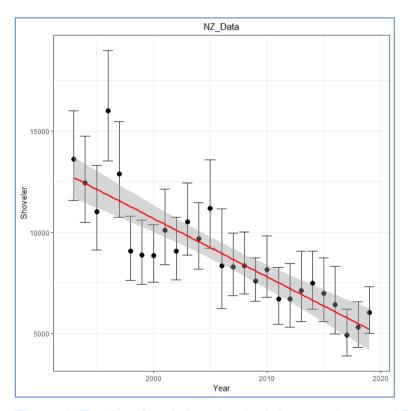


Figure 1. Total national shoveler duck harvest (mean  $\pm$  95% CI) 1993–2019. The least squares estimate is shown as the red solid line.

#### Method

#### Survey Design

The aim of the survey is to detect an annual change in the population of shoveler duck at indicator ponds and to monitor long term changes.

$$\lambda = \frac{P_{t+1} - P_t}{P_t}$$

Where:

 $\lambda$  = Population change at selected shoveler habitats;

 $P_t =$  The population in year t;

 $P_{t+1}$  = The population in year t+1.

Survey forms (Appendix ) were distributed to all Fish and Game Regions who made them available to observers. The survey forms included pre-printed site name, grid references, the name of last year's observer (to try and ensure observes are paired with the same sites each year) and, site access details. Site information was provided to minimise between year observer variation.

The census date was Monday 9<sup>th</sup> of August 2021, to coincide with pre-breeding flock formations (Williams, 1981a). Chosen sites were visited and the number of male and female shoveler duck recorded. Where sex could not be determined due to light conditions, distance, or large numbers, they were recorded as unidentified sex.

#### Study Site

Shoveler prefer lowland fertile waterways (ponds/lakes etc) (Williams, 1981a). We did not have data on this type of habitat to allow us to randomly select count sites so staff were asked in 2000 to select a minimum of 10 count sites in each region where shoveler were known to congregate. Over the 22 years 436 sites (range = 207–291 in 2009 and 2001 respectively; Figure 2) have been counted but some get dropped from year to year due to a number of factors including, loss of access and, consistent zero counts.

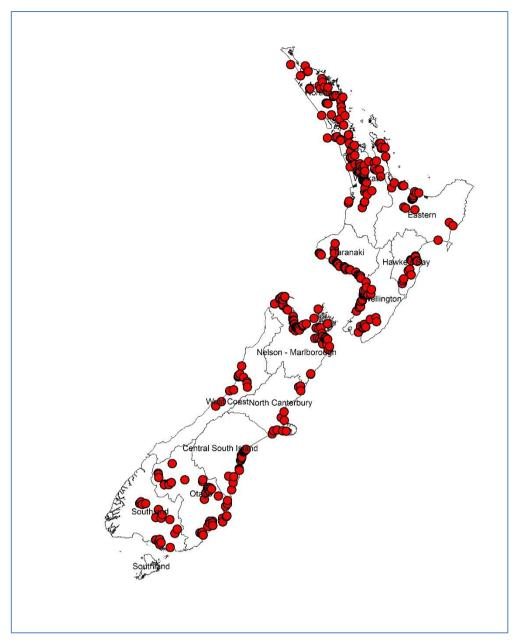


Figure 2. Shoveler count locations (red dots). Black lines are Regional Fish and Game boundaries.

#### **Analysis**

Count data was analysed using two different methodologies; (1) sites that have been counted for the 22 years were summed and, (2) a variant on the route regression method (Geissler and Sauer, 1990) where counts were converted to their natural log  $(lnC_{ij} + 1 = y_{ij})$  and a temporal regression line was fitted to each site then the average regression coefficient across all sites was estimated to provide the long trend. These estimates were derived using a Bayesian hierarchical model (Appendix 1). Priors were left uninformative. Analysis was conducted using the app RStudio (RStudio Team, 2020), package R2OpenBUGS (Sturtz et al., 2005), in program R (R Development Core Team, 2018).

The percentage population change (lambda) was derived as the exponent of the mean regression coefficient:

$$\hat{\lambda} = (e^{\bar{b}} - 1) \times 100 \text{ (Rosenberg, 1998)}$$

#### **Male: Female Ratio**

The chi-square goodness of fit test was used to test whether the expected ratio of 50:50 males to females was observed.

$$\chi^2 = \sum_{i=1}^k \frac{(O-E)^2}{E}$$

Where:

 $E_i$  = The expected frequency of the ith class  $O_i$  = The observed frequency of the ith class

Degrees of freedom; v = k-1 = 2-1 = 1

The Hypothesis is:

*Ho:* That the ratio of males to females is 50:50,  $H_{A:}$  The ratio of males to females is not 50:50.

#### Results

#### **Sites**

A total of 244 sites were counted throughout New Zealand (Table 3; Appendix ). The number of sites counted in each region varied from 9-38. 75 of these sites have been counted for the past 22 years (Table 6, Appendix 6). This was down on last years 81 sites. Regions are highly encouraged to view this table and ensure that these sites (Table 6) are counted each year.

#### Count Spread

75% of the 244 sites were counted on the 9th of August 2021 and 10% on the  $10^{th}$  of August. The remainder were counted between 6 - 11 August 2021.

#### Count Results

10,436 shoveler were counted throughout the country down on last year's 11,325 which was down on the previous year (Table 4).

The trend (average regression coefficient) over the 20 years indicates effectively no change in the shoveler population at the sites counted (percentage change =-0.2; 95% BCI -1.22 - 0.83; n=237; Figure 3). The estimate of the average regression coefficient for the last two years (2020 - 2021) was negative -17.7%; 95% BCI -33 - 1.22). The 95% credible limits span zero (indicating no detectable change) however only just.

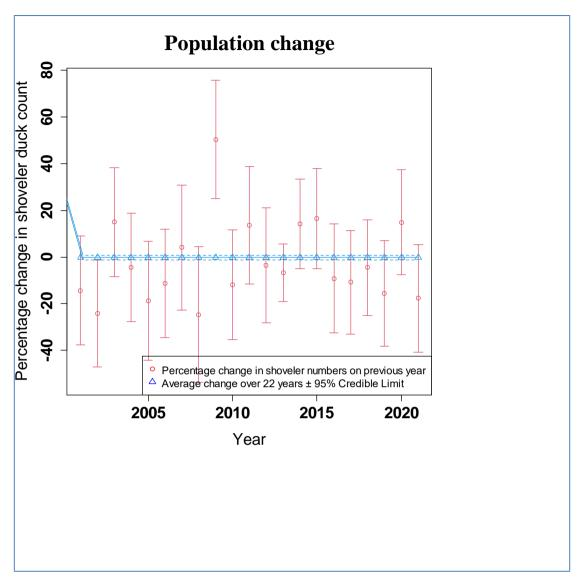


Figure 3. Percentage annual change in shoveler count (red point estimates  $\pm 95\%$  BCI). Blue line is percentage change over the 22 years ( $\pm 95\%$  BCI; n=240).

The sites that have been counted each year (n=75) indicate no linear increase or decrease over time. Two models were analysed to predict population change at these sites, a linear model (GLM), and a cyclic model (Sine). There was no evidence that these models were any different from the Null model (Figure 4; Table 1).

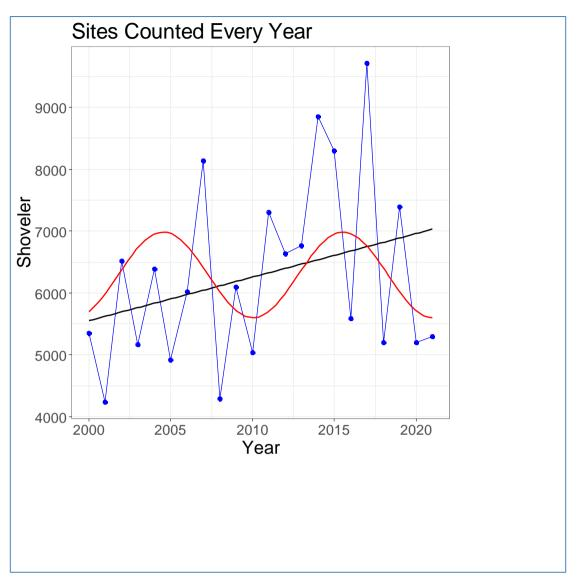


Figure 4. Total shoveler count (blue dots) of the sites that have been counted for all 22 years (n=75). The linear model (black solid line) and the red sine model were a similar fit to the Null model.

Table 1. Relative support of the linear model (GLM) cf. the Sine model. The delta AICc indicates both these models are <2 units from the Null model.

Model	AICc	Delta	AICc	Model	Number of
		AICc	Weights	Likelihood	<b>Parameters</b>
GLM	386.772	0.000	0.417	1.000	3
null	386.814	0.042	0.408	0.979	2
Sine	388.517	1.746	0.174	0.418	4

The effect of weather conditions on observing shoveler indicated that strong wind significantly reduced count (P= 0.007). Rain also contributed to a poor count, but the influence was not as strong (P=0.08). I also looked at the influence of wind with a southerly component, but this receive little support as an impact on count (P=0.18). Observer was highly significant however many observers have used different nomenclature when recording the observer e.g., one year they use initials and then the

net their full name. Observer needs to be standardised (i.e., the same name used for the same observer) before this covariate can be adequately examined.

#### Male female ratios

The 2021 male: female ratio was 1.69 which differs from the 50:50 ratio hypothesised ( $\chi^2 = 351.93$ ; P<0.0001). This is consistent with previous years (Table 2). Over the 22 years the average ratio of recorded males to recorded females is 1.58 ( $\chi^2 = 5425.3$ ; P<0.0001).

Table 2. Male: Female Ratio by year

Year	M:F Ratio
2000	1.55
2001	1.56
2002	1.48
2003	1.48
2004	1.41
2005	1.52
2006	1.27
2007	1.38
2008	1.64
2009	1.71
2010	1.63
2011	1.67
2012	2.15
2013	1.48
2014	1.63
2015	1.62
2016	1.57
2017	1.62
2018	1.56
2019	1.6
2020	1.53
2021	1.69

Table 3. Number of sites counted by year and region

Year	Northland	Auckland/ Waikato	Eastern	Taranaki	Hawke's Bay	Wellington	Nelson/ Marlborou gh	West Coast	North Canterbury	Central South Island	Otago	Southland	Total
2000	19	47	17	23	10	18	63	10	7	16	42	16	288
2001	20	48	17	23	10	22	67	11	8	17	32	16	291
2002	23	27	17	15	9	20	45	12	9	20	30	15	242
2003	21	26	16	16	9	22	43	14	8	20	30	16	241
2004	18	17	18	16	9	23	44	13	9	20	29	16	232
2005	21	22	18	23	9	23	56		7	20	31	16	246
2006	16	21	18	18	11	23	55	12	9	20	27	16	246
2007	22	20	18	22	11	23	42	12	9	20	29	16	244
2008	12	20	19	11	10	23	33	12	9	22	21	16	208
2009	10	21	17	11	11	24	26	12	9	22	23	16	202
2010	12	21	19	21	11	29	26	12	8	22	25	16	222
2011	12	20	16	22	11	32	26	12	5	22	26	16	220
2012	13	20	16	22	10	32	26	12	7	22	31	17	228
2013	15	20	19	23	10	32	26	13	8	22	32	12	232
2014	15	20	20	25	10	32	26	13	8	22	31	17	239
2015	15	20	20	25	12	32	26	13	9	22	35	17	246
2016	19	21	19	25	11	31	26	13	9	22	35	17	248
2017	21	21	17	25	11	31	24	13	9	22	38	17	249
2018	26	21	17	25	9	30	23	13	9	22	38	17	250
2019	29	22	18	26	9	30	21	14	9	22	38	17	255
2020	29	21	17	25	9	21	21	14	9	21	37	16	240

Year	Northland	Auckland/ Waikato	Eastern	Taranaki	Hawke's Bay	Wellington	Nelson/ Marlborou gh	West Coast	Island North Canterbury	ent	Otago	Southland	Total
2021	28	22	18	25	9	22	20	14	9	22	38	17	244

Table 4 Shoveler and grey teal counts for the last seven years (2015–2021) by region (previous years are in Appendix 2)

Row Labels	2015	2016	2017	2018	2019	2020	2021
Auckland/Waikato							
Sum of Shoveler Males	614	355	272	253	417	398	311
Sum of Shoveler Females	406	258	161	143	193	202	212
Sum of Shoveler Unknown Sex	1751	1450	1826	1695	2239	2632	2880
Sum of Total Shoveler	2771	2063	2259	2091	2849	3232	3403
Sum of Grey Teal	293	187	424	505	301	205	190
Central South Island							
Sum of Shoveler Males	442	352	450	178	99	391	116
Sum of Shoveler Females	243	191	328	110	63	245	74
Sum of Shoveler Unknown Sex	38	125	147	53	188	47	7
Sum of Total Shoveler	723	668	925	341	350	683	197
Sum of Grey Teal	2573	2395	3731	1182	3383	3991	456
Eastern							
Sum of Shoveler Males	189	112	64	68	87	140	131
Sum of Shoveler Females	166	86	37	44	61	99	87
Sum of Shoveler Unknown Sex	41	265	53	112	180	69	12
Sum of Total Shoveler	396	463	154	224	328	308	230
Sum of Grey Teal	300	57	131	86	187	181	75

Hawke's Bay							
Sum of Shoveler Males	91	621	1395	140	246	209	198
Sum of Shoveler Females	76	280	595	60	321	149	186
Sum of Shoveler Unknown Sex	2830	703	2377	1662	1515	52	252
Sum of Total Shoveler	2997	1604	4367	1862	2082	410	636
Sum of Grey Teal	18	382	1667	5	0	62	65
Nelson/Marlborough							
Sum of Shoveler Males	134	181	167	176	138	290	111
Sum of Shoveler Females	58	143	102	63	77	120	44
Sum of Shoveler Unknown Sex	1714	1525	1108	2213	1507	1944	1676
Sum of Total Shoveler	1906	1849	1377	2452	1722	2354	1831
Sum of Grey Teal	77	350	347	207	166	329	166
North Canterbury							
Sum of Shoveler Males	128	217	561	188	88	156	40
Sum of Shoveler Females	88	184	568	132	67	138	29
Sum of Shoveler Unknown Sex	164	240	0	86	2046	155	0
Sum of Total Shoveler	380	641	1129	406	2201	449	69
Sum of Grey Teal	445	640	880	589	2253	153	20
Northland							
Sum of Shoveler Males	67	14	57	116	64	112	44
Sum of Shoveler Females	36	8	42	58	44	53	45
Sum of Shoveler Unknown Sex	0	0	0	6	0	10	81
Sum of Total Shoveler	103	22	99	180	108	175	170
Sum of Grey Teal	99	56	42	67	58	125	39
Otago							
Sum of Shoveler Males	183	391	1412	300	487	392	1055
Sum of Shoveler Females	128	346	982	183	378	332	793
Sum of Shoveler Unknown Sex	1387	354	23	448	436	541	0

Sum of Total Shoveler	1698	1091	2417	931	1301	1265	1848
Sum of Grey Teal	800	735	1256	871	1053	628	776
Southland							
Sum of Shoveler Males	393	782	460	487	614	516	551
Sum of Shoveler Females	240	457	155	219	213	196	192
Sum of Shoveler Unknown Sex	22	63	50	26	49	4	17
Sum of Total Shoveler	655	1302	665	732	876	716	760
Sum of Grey Teal	271	448	344	246	298	770	296
Taranaki							
Sum of Shoveler Males	326	194	198	190	199	178	266
Sum of Shoveler Females	161	88	80	66	75	69	110
Sum of Shoveler Unknown Sex	692	16	47	268	218	54	14
Sum of Total Shoveler	1179	298	325	524	492	301	390
Sum of Grey Teal	397	55	171	286	196	125	153
Wellington							
Sum of Shoveler Males	491	979	459	674	215	533	297
Sum of Shoveler Females	289	623	335	682	169	567	166
Sum of Shoveler Unknown Sex	419	88	135	51	827	135	318
Sum of Total Shoveler	1199	1690	929	1407	1211	1235	781
Sum of Grey Teal	354	374	226	321	832	643	185
West Coast							
Sum of Shoveler Males	34	50	42	27	62	128	74
Sum of Shoveler Females	22	40	36	24	35	69	47
Sum of Shoveler Unknown Sex	85	0	9	0	0	0	0
Sum of Total Shoveler	141	90	87	51	97	197	121
Sum of Grey Teal	278	446	121	405	377	337	212
<b>Total Sum of Shoveler Males</b>	3092	4248	5537	2797	2716	3443	3194
<b>Total Sum of Shoveler Females</b>	1913	2704	3421	1784	1696	2239	1985

Total Sum of Shoveler Unknown Sex	9143	4829	5775	6620	9205	5643	5257
<b>Total Sum of Total Shoveler</b>	14148	11781	14733	11201	13617	11325	10436
Total Sum of Grey Teal	5905	6125	9340	4770	9104	7549	2633

#### **Discussion**

Fish and Game staff and volunteers conducted the 22<sup>nd</sup> annual national shoveler count in August 2020. Although termed National the sites were not randomly selected, so the survey is considered an index of population status.

#### Count Results

The 2021 total count was the lowest since 2010. This could be in part explained by the poor counting conditions (see discussion below) but may signal that the population was down. The long-term trend however shows little change over the 22 years. The population does show signs of annual fluctuation (as would be expected) but the sites we count each year show that there is no sign of a consistent negative or positive trend.

There are issues however with a single count providing an indication of population change. For example, this survey does not account for detectability or observer bias. Detectability is influenced by the distance from the observer to the birds, cover, weather, light etc. The observer bias is influenced by such things as skill and the type of binoculars they use. To overcome some of this bias survey sheets are circulated prior to the count with details of who conducted the count in the preceding year, to try and ensure that the same person counts the same sites each year with instructions on where to count the birds from (i.e., standardise the observation point). Detectability is difficult to accurately assess and may bring its own set of bias and inaccuracy (depending on the surveyor). In some larger wetland complexes detectability may also change due wetland water levels as birds may be more concentrated or widely dispersed depending on habitat availability, particularly in tidal areas. Shoveler however generally, appear to occupy the same areas of the wetlands from year to year, perhaps reducing the consequences of not recording detectability. Weather, particularly wind appears to impact on the count. This year strong southerly winds were reported from many areas on count day. A number of surveyors choose to count after the count day as it was too windy with others commenting that they considered the weather was impacting on how many birds they were observing or were unable to get a count at all. In future if it is too windy surveyors should consider delaying their count to the following day of conducting it a day early if the forecast is bad.

#### Sites

The non-random selection of survey sites is a weak point in the monitoring programme. Ideally a random sample would be taken from all shoveler habitat but as we have not mapped national shoveler habitat this cannot be easily done. Staff should be encouraged to record shoveler habitat during their normal activities to enable the development of a shoveler habitat database. Alternatively, we could use GIS to map highly fertile wet areas and randomly sample ponds within these zones. Land Environments of New Zealand (LENZ; Leathwick et al., 2003) could be used to assist in developing fertile wet GIS layers. Another option would be to canvas hunters during the gamebird harvest survey in order to help identify areas that staff may not be aware of that hold shoveler.

The consequence of non-random habitat selection is that no formal inference about the status of the national population can be made. Readers will have to judge for themselves if 240 odd counts are a fair representation of the National shoveler population.

#### Sex ratios

The consistent imbalance of males: females in the count data may be due to the ease of distinguishing a male shoveler from other waterfowl at this time of the year, or it may be that males were identified as males and females as unidentified sex, or it may be a true reflection of the population balance. This imbalance is very similar to mallards trapped for banding in the Eastern Region (1.5 juvenile males: juvenile females; 1.35 adult males: adult females) (McDougall, 2010) and many other dabbling duck populations globally which is largely attributed to sex specific mortality. Shoveler banding data (Department of Conservation band schedules 1973 – 1986) further corroborates these observations with an imbalance of 2.5 mallard males to females (McDougall unpublished data).

#### Count Date

The 9<sup>th</sup> of August was chosen as count date. This date coincides with the end of the waterfowl season and the pre-breeding flocks that begin to gather at the end of July (Williams, 1981a). The timing of the count is a compromise between females moving away to nest and the end of the waterfowl season.

The count date was brought forward in 2001, following comments from a number of observers that they believed the 20<sup>th</sup> of August was too late. They considered the lack of females was an indication that they had already left to breed. The male female ratios reported in Table 2 doesn't support this supposition (the ratio in 2000 is no different from subsequent years when the count was earlier. Williams (1981a) reports shoveler sex ratios as almost two males to one female and reports that most pairs are established by September and are starting to leave the flocks to nest. It is likely that the imbalance in the sex ratio is a true reflection of the population dynamics at the time of the count rather than a large number of females away nesting.

#### Analysis technique

A regression estimate of the natural log of the count data over time was calculated and the average of these slope estimates were back transformed to indicate annual percentage population change. We have termed this a variant on the route regression method. Using the route regression method is useful where counted sites are not consistent from year to year. In addition:

- New sites can be included.
- Small sites are comparable to large sites.
- Sites that are disturbed or missed don't affect the estimate (but may affect the error of the estimate).
- The estimate is an estimate of the change in population with an associated error.

Nevertheless, this method provides no insight on the total population size and, as alluded to above, is compromised by lack of randomisation in count site selection.

Managers are left to judge for themselves if the average trend of approximately 240 sites is going to be indicative of the population at large. The 75 sites counted each year probably provide a good basis for a longitudinal study, however these sites might be preferred shoveler habitat and not reflect what is happening to the wider population. The counts at these sites may in fact increase in years when other habitat has dried up or is sub-optimal and the population has decreased. Six of these sites that have been counted each year (as at 2020) were not counted this year. For future counts these sites need to be clearly identified so surveyors do not drop any more.

#### **Conclusion and Recommendations**

Shoveler duck at the sites counted appear to be relatively stable over the long term.

Fish and Game should consider a review of the survey. The review could consider:

- Inclusion of randomly selected sites (some form of random stratified design)<sup>1</sup>?
- Consider creating a database of known shoveler habitat.
- Is it useful to know the size of the national population of shoveler duck (for example every five years), or density (shoveler km<sup>-2</sup>)?
- Should Fish and Game agree on a national harvest strategy given the presumption that the population is monitored as such?

Further, this report highlights the decreasing mean annual harvest of shoveler duck nationally. This warrants further investigation.

## **Acknowledgments**

The assistance of all Fish and Game Councils and their staff is acknowledged, as well as all the individuals and organisations such as the Ornithological Society whose help in the counts was greatly appreciated.

<sup>1</sup> An application for research funding was being prepared just prior to the Covid-19 outbreak. Given the predicted loss of income this application has been put on hold.

16

#### References

- BALHAM, R. W. & MIERS, K. H. 1959. Mortality and survival of grey and mallard ducks in banded in New Zealand. *In:* AFFAIRS, N. Z. D. O. I. (ed.).
- BARKER, R. J. 1990. Paradise shelduck band recoveries in the Wanganui District. *Notornis*, 26, 173-181.
- CAITHNESS, T., CHEYNE, J., NEILSON, M., ROOK, H., SUTTON, R. & WILLIAMS, M. 2002. Post-moult dispersal of Australasian shoveler (Anas rhynchotis) within New Zealand. *Notornis*, 49, 219-232.
- GEISSLER, P. H. & SAUER, J. R. 1990. Topics in route-regression analysis. Biological report. U. S. Fish and Wildlife Service. Washington DC[BIOL. REP. U. S. FISH WILDL. SERV.]. 90.
- LEATHWICK, J., WILSON, G., RUTLEDGE, D., WARDLE, P., MORGAN, F., JOHNSTON, K., MCLEOD, M. & KIRKPATRICK, R. 2003. *Land Environments of New Zealand*, David Bateman Ltd., Auckland.
- LINK, W. A. & BARKER, R. J. 2010. Bayesian Inference with ecological applications, London, Elserier.
- MCCARTHY, M. A. 2007. *Bayesian Methods for Ecology*, New York, Cambridge University Press.
- MCDOUGALL, M. 2010. 2009-2010 Banding Report Fish and Game New Zealand, Eastern Region.: Fish & Game NZ, Eastern Region.
- MCDOUGALL, M. 2012. *Towards Adaptive Management of Parera and Mallard Duck in New Zealand*. Conservation Biology Thesis, Massey.
- MCDOUGALL, M. B. 2020. 2019 National Game Bird Hunter Survey. Rotorua: Fish and Game NZ.
- R DEVELOPMENT CORE TEAM. 2018. R: A language and environment for statistical computing, reference index version 3.5.1. R Foundation for Statistical Computing [Online]. Vienna, Austria. Available: <a href="http://www.R-project.org">http://www.R-project.org</a> [Accessed].
- RODWAY, M. Year. Internal Fish and Game Report, from the Game bird technical committee to Fish and Game NZ. *In:* Game bird monitoring seminar, September 1 3 1999 1999 Christchurch.
- ROSENBERG, D. 1998. Methods for analyzing trend data. *Analytical methods in maternal and child health. Available from: URL: www. uic. edu/sph/dataskills/publications*.
- RSTUDIO TEAM 2020. RStudio: Integrated Development Environment for R. Boston, MA.
- STURTZ, S., LIGGES, U. & GELMAN, A. 2005. R2WinBUGS: A Package for Running WinBUGS from R. *Journal of Statistical Software*, 12, 1-6.
- SUTTON, R., CHEYNE, J., NEILSON, M. & WILLIAMS, M. 2002. Recoveries of Australasian shoveler (Anas rhynchotis) banded as ducklings in southern New Zealand. *Notornis*, 49, 209-218.
- WILLIAMS, M. 1981a. The Duckshooter's Bag, The Wetland Press, wellington NZ.
- WILLIAMS, M. 1981b. Recoveries of paradise shelducks banded in the Taihape, Nelson, Marlborough, Waitaki and Southland districts, Te Rau Press.

## Appendix 1

### Hierarchical model of long term count

```
shov_21<-function(){
 for( i in 1: N) {
  for( j in 1 : T ) {
    Y[i, j] \sim dnorm(mu[i, j],tau.c)
   mu[i, j] \leftarrow alpha[i] + beta[i] * (x[j] - xbar)
  alpha[i] ~ dnorm(alpha.c,tau.alpha)
  beta[i] ~ dnorm(beta.c,tau.beta)
 tau.c \sim dgamma(0.001, 0.001)
 sigma <- 1 / sqrt(tau.c)
 alpha.c \sim dnorm(0.0, 1.0E-6)
 sigma.alpha~ dunif(0,100)
 sigma.beta~ dunif(0,100)
 tau.alpha<-1/(sigma.alpha*sigma.alpha)
 tau.beta<-1/(sigma.beta*sigma.beta)
 beta.c \sim dnorm(0.0,1.0E-6)
 alpha0 <- alpha.c - xbar * beta.c
```

Appendix 2
Shoveler and grey teal counts by region and year

**Table 5. Count data 2000 - 2004** 

	2000	2001	2002	2003	2004	2005	2006	2007	2008	2009	2010	2011	2012	2013	2014	201
Auckland/Waikato																
Sum of Shoveler Males	561	356	181	242	186	322	222	62	123	201	572	619	175	475	498	35
Sum of Shoveler Females	397	240	94	176	139	227	150	36	69	161	328	222	102	303	379	25
Sum of Shoveler Unknown Sex	168	1434	259	987	1602	151	2210	1548	1010	934	268	2247	713	982	4144	145
Sum of Total Shoveler	1126	2030	534	1405	1927	700	2582	1646	1202	1296	1168	3088	990	1760	5021	206
Sum of Grey Teal				0	348	732	15	98	0	12	511	101	446	1000	348	18
Central South Island																
Sum of Shoveler Males	0	229	166	241	168	174	267	220	267	825	265	228	1296	191	1161	35
Sum of Shoveler Females	0	138	140	167	115	127	210	154	122	242	122	183	67	97	437	19
Sum of Shoveler Unknown Sex	629	94	160	31	52	134	18	56	98	49	281	33	99	511	16	12
Sum of Total Shoveler	629	461	466	439	335	435	495	430	487	1116	668	444	1462	799	1614	66
Sum of Grey Teal					510	3033	2143	1817	4882	4303	3467	5980	3011	3102	3746	239
Eastern																
Sum of Shoveler Males	549	232	77	177	638	216	99	162	57	119	149	60	96	64	110	11
Sum of Shoveler Females	288	124	60	121	402	82	58	104	40	72	58	31	62	42	91	8
Sum of Shoveler Unknown Sex	285	2786	683	931	91	697	936	534	1027	59	731	174	129	163	80	26
Sum of Total Shoveler	1122	3142	820	1229	1131	995	1093	800	1124	250	938	265	287	269	281	46
Sum of Grey Teal					38	146	113	111	44	149	92	208	83	438	173	5
Hawke's Bay																
Sum of Shoveler Males	446	400	267	307	357	355	55	183	97	161	430	223	128	51	17	62
Sum of Shoveler Females	304	281	200	188	235	246	36	133	102	77	148	115	105	36	15	28
Sum of Shoveler Unknown Sex	2404	1055	3059	1575	2501	2093	2834	4243	1803	2758	2373	1988	3054	2644	1615	70

Sum of Total Shoveler	3154	1736	3526	2070	3093	2694	2925	4559	2002	2996	2951	2326	3287	2731	1647	160
Sum of Grey Teal					283	3836	458	2529	212	854	385	375	161	277	260	38
Nelson/Marlborough																
Sum of Shoveler Males	111	116	122	198	155	205	169	135	143	236	82	165	257	132	71	18
Sum of Shoveler Females	61	100	94	204	120	141	111	93	112	179	69	96	183	126	47	14:
Sum of Shoveler Unknown Sex	453	22	27	301	366	1055	851	1373	327	885	668	694	1707	2230	1615	152
Sum of Total Shoveler	625	238	243	703	641	1401	1131	1601	582	1300	819	955	2147	2488	1733	1849
Sum of Grey Teal					957	1220	170	468	105	547	872	115	66	247	110	35
North Canterbury																
Sum of Shoveler Males	83	38	278	482	181	120	108	636	27	148	106	101	186	80	194	21
Sum of Shoveler Females	68	27	124	308	152	124	89	586	21	112	122	92	102	56	116	18
Sum of Shoveler Unknown Sex	185	143	124	10	73	65	482	256	0	75	13	0	0	62	68	24
Sum of Total Shoveler	336	208	526	800	406	309	679	1478	48	335	241	193	288	198	378	64
Sum of Grey Teal					4014	3570	4135	1966	86	0	510	1025	250	23	178	64
Northland																
Sum of Shoveler Males	30	53	28	53	60	41	24	12	64	17	23	33	101	46	54	1
Sum of Shoveler Females	27	44	26	49	46	27	28	9	73	12	24	13	76	31	26	
Sum of Shoveler Unknown Sex	0	5	0	0	1	0	0	0	0	0	0	1	0	0	0	
Sum of Total Shoveler	57	102	54	102	107	68	52	21	137	29	47	47	177	77	80	2:
Sum of Grey Teal					246	158	43	44	37	73	13	67	36	46	159	5
Otago																
Sum of Shoveler Males	0	800	662	123	110	760	578	568	296	350	266	158	482	417	148	39:
Sum of Shoveler Females	0	505	507	105	96	509	532	475	120	331	233	204	444	348	285	34
Sum of Shoveler Unknown Sex	1073	136	290	826	1103	241	213	423	535	338	430	845	57	737	639	35
Sum of Total Shoveler	1073	1441	1459	1054	1309	1510	1323	1466	951	1019	929	1207	983	1502	1072	109
Sum of Grey Teal					1496	1926	1940	863	895	361	810	392	759	2773	1091	73!
Southland																
Sum of Shoveler Males	369	260	27	92	98	216	117	228	126	114	183	430	489	337	380	78:

Sum of Shoveler Females	210	164	22	96	101	116	103	133	68	72	93	257	243	153	214	45
Sum of Shoveler Unknown Sex	56	134	806	651	1118	640	359	519	204	569	537	102	128	0	105	63
Sum of Total Shoveler	635	558	855	839	1317	972	579	880	398	755	813	789	860	490	699	130
Sum of Grey Teal					268	243	317	128	377	604	175	295	429	144	195	44
Taranaki																
Sum of Shoveler Males	76	100	155	135	30	72	8	25	26	51	85	203	147	207	227	194
Sum of Shoveler Females	47	84	114	98	25	58	3	22	10	27	63	134	86	124	120	8
Sum of Shoveler Unknown Sex	210	196	165	68	238	3	121	124	0	40	82	115	37	29	11	1
Sum of Total Shoveler	333	380	434	301	293	133	132	171	36	118	230	452	270	360	358	29
Sum of Grey Teal					7	44	76	23	0	29	98	93	43	34	160	5.
Wellington																
Sum of Shoveler Males	246	480	253	455	203	152	114	489	347	461	366	565	657	569	303	979
Sum of Shoveler Females	196	244	104	150	94	78	67	214	220	293	265	313	364	412	202	623
Sum of Shoveler Unknown Sex	755	459	815	787	367	311	243	60	108	116	45	175	196	72	44	8
Sum of Total Shoveler	1197	1183	1172	1392	664	541	424	763	675	870	676	1053	1217	1053	549	169
Sum of Grey Teal					269	322	146	381	84	178	216	217	169	292	203	37
West Coast																
Sum of Shoveler Males	39	34	37	125	89		48	55	71	54	35	82	80	48	68	50
Sum of Shoveler Females	18	37	40	115	85		38	51	47	30	42	49	71	36	54	4
Sum of Shoveler Unknown Sex	48	49	32	50	66		71	0	3	0	0	0	0	4	0	
Sum of Total Shoveler	105	120	109	290	240		157	106	121	84	77	131	151	88	122	9
Sum of Grey Teal					210		91	79	270	83	142	317	206	113	69	44
Total Sum of Shoveler Males	2510	3098	2253	2630	2275	2633	1809	2775	1644	2737	2562	2867	4094	2617	3231	424
Total Sum of Shoveler Females	1616	1988	1525	1777	1610	1735	1425	2010	1004	1608	1567	1709	1905	1764	1986	270
Total Sum of Shoveler Unknown Sex	6266	6513	6420	6217	7578	5390	8338	9136	5115	5823	5428	6374	6120	7434	8337	482
Total Sum of Total Shoveler	10392	11599	10198	10624	11463	9758	11572	13921	7763	10168	9557	10950	12119	11815	13554	1178
Total Sum of Grey Teal				0	8646	15230	9647	8507	6992	7193	7291	9185	5659	8489	6692	612

## **Appendix 3**

# **Shoveler Counts Survey Sheet**

Fish & Game Region:	Observer:
Date:	Time:
Location:	Grid ref:
Map No (260 Series):	<u> </u>
Access Details:	
Weather Conditions	
Wind direction:	Wind Strength <sup>1</sup> :
Cloud <sup>2</sup> :	Rain <sup>3</sup> :
Shoveler Males:	<u> </u>
Shoveler Females:	<u> </u>
Shoveler unknown sex:	<u> </u>
Total Shoveler:	<u> </u>
Comments:	

#### Please return completed form to your nearest Fish and Game Office

If you have any queries phone Matthew M<sup>c</sup>Dougall 07-357-5501 (wk) 07-357-2687 (AH)

Wind strength: Nil, moderate, Strong.
 Cloud: Estimate percentage cover; eg no cloud 0%, complete cover 100% cover.

<sup>&</sup>lt;sup>3</sup> Rain: Drizzle, Moderate Showers, Heavy Showers, Moderate, Heavy.

Appendix 4

# 2021 Count Details

# count by region

Region	Auckland/Wail	kato			
	Site	Males	Females	Unknown Sex	Total
	Caldwells Dam	17	5	5	27
	Chick's Pond	1	1	0	2
	Clarks Bay Shelbank	6	2	0	8
	David Saxton Wetland	0	0	0	0
	Fisher Pond	3	5	2	10
	Helensville Oxy. Ponds	13	9	0	22
	Kidds, Karaka	31	10	0	41
	Lake Pokorua	0	0	27	27
	Lake Waikare	0	0	2340	2340
	Leighton's Lake	20	10	0	30
	Mangere Water Storage	14	4	0	18
	Murray Young Wetland	0	0	0	0
	North Shore Oxy. Ponds	1	1	0	2
	Ralph Road Ponds	0	0	0	0
	Rhyburns Lagoon	53	29	0	82
	Strakas Refuge	0	0	0	0
	Tee Head Pond	8	6	0	14
	Tuakau Oxy. Ponds	117	114	0	231
	Wairewa Oxy. Ponds	19	12	0	31
	Wellsford Oxy Ponds	8	4	0	12
	Whangamarino	0	0	506	506
	Whitney's Lake	0	0	0	0
Region	Central South I	sland			
	Site	Males	Females	Unknown Sex	Total
	All Day Bay Lagoon	9	7	0	16
	Bells Irrigation Pond	0	0	0	0
	Bortons Settling Pond	0	0	0	0
	Devils Bridge Wetland	24	16	0	40
	Horseshoe Lagoon	0	0	0	0
	Normanby Lagoon	0	0	0	0
	Old Orari Lagoon	5	2	0	7

	Opihi Lagoon	0	0	0	0
	Opihi Lagoon Nth Arm	19	4	0	23
	Opihi Lagoon Sth Arm	0	0	0	0
	Orari Lagoon	0	0	0	0
	Otipua Wetland	6	5	6	17
	Pareora Freezing Works	0	0	0	0
	Pareora Lagoon	6	4	0	10
	Pig Hunting Creek Lagoon	5	2	0	7
	Rooneys Pond	0	0	0	0
	Saltwater Creek	0	0	0	0
	Smithfield Settling Pond	1	1	0	2
	Spider Lagoon	1	0	1	2
	Wainono Lagoon	34	27	0	61
	Wainono Reserve	1	1	0	2
	Washdyke Lagoon	5	5	0	10
Region	Eastern				
	Site	Males	Females	Unknown Sex	Total
	Aniwhenua Lake	2	1	0	3
	Awaiti Wildlife	24	13	0	37
	Bethleham Wetlands	9	6	0	15
	Bookers Pond	0	0	0	0
	Braemar Lagoon				
	East Valley Pond	0	0	0	0
	Kaituna Cut	0	0	0	0
	Kaituna Wildlife	0	0	0	0
	Kawerau Road Pond	0	0	0	0
	Matata Wildlife Refuge	15	7	2	24
	Poverty Bay Golf Club	11	20	0	31
	Repongaere Lake Rerewhakaaitu	0	0	0	0
	Rerewnakaanu Rotomahana Wildlife	2	2	2	6
	Rotoroa Lake	4	4	0	8 58
	Tamurenui Lake	32 0	18 0	8	0
	Thornton Lagoon	32	16	0	48
	Whakaki Lagoon	0	0	0	0
Region	-	U	U	Ü	U
region	Hawke's Bay	Males	Females	Unknown Sex	Total
	Clive East Road	15	22	0	37
	Horseshoe Lake	0	0	29	29
	Lagoon Farm	42	18	0	60
	<i>5</i>			<u>-</u>	

	Pirimu	9	4	35	48
	Poukawa	0	0	173	173
	Turfrey Swamp	10	12	0	22
	Waitangi (Horseshoe)	42	51	0	93
	Westshore Ponds	41	52	0	93
	Willow Dam	39	27	15	81
Region	Nelson/Marlboro	ugh			
	Site	Males	Females	Unknown Sex	Total
	Bell's Island	14	6	0	20
	Best Island	3	1	0	4
	Big Lagoon	0	0	410	410
	Coastal Highway Pond	0	0	0	0
	Havelock Estuary	0	0	86	86
	Kumaras/Oxidation Ponds	10	2	0	12
	Kumera Estuary	0	0	0	0
	Lake Grassmere	0	0	0	0
	Maori Lookout	0	0	1180	1180
	Mapua	0	0	0	0
	Mapua School	0	0	0	0
	Motueka Sandspit	0	0	0	0
	Moutere Inlet	0	0	0	0
	Mouth of O'Connor's	0	0	0	0
	Oxidation Ponds	0	0	0	0
	Pearl Creek	0	0	0	0
	Port Motueka Estuary	4	1	0	5
	Te Aropipi Channel				
	Wakapuaka Oxidation	77	33	0	110
	Wakapuaka Pond	3	1	0	4
Region	North Canterbury	7			
	Site	Males	Females	Unknown Sex	Total
	Cheviot Settling Ponds	18	10	0	28
	Coopers Lagoon	4	5	0	9
	Greenpark Sands (Lake	0	0	0	0
	Harts Creek Reserve	1	1	0	2
	Lake Ellsmere - Kaituna	0	0	0	0
	Lake Forsyth	3	3	0	6
	St Annes Lagoon	6	4	0	10
	Styx Mill Reserve	4	4	0	8
	The Sister Ponds	4	2	0	6
Region	Northland				

	Site	wates	remaies	Unknown Sex	lotai
	Borrowcut Wetland	2	1	0	3
	Dargaville (Oxidation	0	0	0	0
	Flaxmill Wetland	0	0	0	0
	Glinks Gully	0	0	0	0
	Greenheart Pond	0	0	0	0
	Hikurangi Oxidation				
	Hokianga (Rawene	13	9	0	22
	Kaitaia Oxidation Ponds	0	10	81	91
	Kaiwaka Rail Pond	0	0	0	0
	Karikari Oxidation Ponds	0	0	0	0
	Kawakawa Wetlands	12	8	0	20
	Lake Omapere Kaikohe	0	0	0	0
	Lake Ora	2	2	0	4
	Lake Owhareiti	2	2	0	4
	Mangawhai Pond	0	0	0	0
	Ngunguru Oxidation Pond	10	6	0	16
	Opahi Swamp	2	2	0	4
	Port Marsden Hwy Ponds	1	1	0	2
	Red Hill	0	4	0	4
	Ruakaka Oxidation	0	0	0	0
	Smiths Irrigation	0	0	0	0
	Taipa Marsh	0	0	0	0
	Taipa Oxidation Ponds	0	0	0	0
	Waipu Oxidation Ponds				
	Wairua wetlands	0	0	0	0
	Waitangi Wetlands	0	0	0	0
	Waro Lake	0	0	0	0
	Whangarei	0	0	0	0
Region	Otago				
	Site	Males	Females	Unknown Sex	Total
	Balclutha Backwater	0	0	0	0
	Balclutha Oxidation	60	52	0	112
	Blakelys Dam	40	38	0	78
	Blueskin Bay	0	0	0	0
	Borrow Pits	8	4	0	12
	Camerons Dam	17	9	0	26
	Carr's Oxbow	0	0	0	0
	Creamery RD Pond	0	0	0	0
	Duffys Lane	0	0	0	0

Males

**Females** 

Unknown Sex

Total

Site

	Handaham I arası	150	102	0	252
	Hawksbury Lagoon Inch Clutha WMR	150 40	102 38	0	252 78
	Kaikorai Estuary	0	0	0	0
	Kaitangita Oxidation	0	0	0	0
	Kogans Bridge Oxbows	0	0	0	0
	Lake Dunstan	18	24	0	42
	Lake Tuakitoto	282	183	0	465
	Lake Vaihola	0	0	0	0
	Lake Waipori	0	0	0	0
	Lone Pine Reservior	50	38	0	88
	Mathias Dam	52	50	0	102
	McSkimmings Pond	20	26	0	46
	Merton Arm	5	3	0	8
	Old River Channel	0	0	0	0
	Palmerston Oxidation	18	18	0	36
	Patersons Dam	0	0	0	0
	Prison Oxidation Ponds	0	0	0	0
	Ranfurly Sewage	0	0	0	0
	Rutherfords Dam	42	33	0	75
	Sinclair Wetland	10	4	0	14
	Stirling Oxidation	0	0	0	0
	Styx	40	25	0	65
	Taieri Lake	5	5	0	10
	Taieri Mouth School Takitakitoa Wetlands	0 152	0 100	0	0 252
	Tomahawk Lagoon	1	1	0	2
	Waikouaiti Sewage	10	10	0	20
	Winmill Dam	35	30	0	65
Region	Southland			Ü	95
g.c	Site	Males	Females	Unknown Sex	Total
	Acton Downs Pond	1	1	0	2
	Big Lagoon	92	30	2	124
	City Lagoon	89	38	10	137
	Daffodil Bay	0	0	0	0
	Dawson City GMA				
	Gore Oxidation Ponds	244	71	0	315
	Lake Murihiku	36	13	5	54
	Lake Te Anau Outlet	0	0	0	0

Finegand WR

	Little Lake Waituna	0	0	0	0
	Lumsden Oxidation	22	12	0	34
	Mataura Oxidation	40	17	0	57
	Outlet Area Kakapo	0	0	0	0
	Peter Menlove's Pond	6	2	0	8
	Riversdale Gravel Pit	0	0	0	0
	Ryan's Pond	11	3	0	14
	Te Anau Oxidation Ponds	4	3	0	7
	Waimatuku Wetland	6	2	0	8
Region	Taranaki				
	Site	Males	Females	Unknown Sex	Total
	Eltham Oxidation Ponds	30	12	0	42
	Hawera Oxidation Ponds	11	6	0	17
	Julian's Lake	9	5	0	14
	Kaitoke Lake	24	9	0	33
	Lake Herengawe	4	1	0	5
	Lake Marahau	3	2	0	5
	Lake Oturi	4	2	0	6
	Lake Pauri	3	3	0	6
	Lake Rotokauwau	45	19	0	64
	Lake Waiau	0	0	0	0
	Lake Waikato	1	1	0	2
	Lake Waipu	37	18	0	55
	Lake Westmere	13	9	0	22
	Lake Wiritoa	1	1	0	2
	Lower Ball Road	9	3	0	12
	Lower Taumaha Road	0	0	0	0
	Manaia Oxidation Ponds	0	0	0	0
	Milne's Lake	0	0	0	0
	Nowell's Lake	0	0	0	0
	Opunake Oxidation Ponds	3	1	0	4
	Opunaki Lake	0	0	14	14
	Patea Oxidation Ponds	52	12	0	64
	Ratana Oxidation Ponds	0	0	0	0
	Stratford Oxidation Ponds	17	6	0	23
	Waverly Oxidation	0	0	0	0
Region	Wellington				
	Site	Males	Females	Unknown Sex	Total
	Barton's Lagoon	0	0	0	0
	Carterton Sewage Ponds	10	10	0	20

	Duncans Lagoon	6	4	200	210
	Featherston Sewage	0	0	0	0
	Kourarau Dam	2	0	0	2
	Lake Omanu	0	0	0	0
	Lake Omanuka	14	5	0	19
	Lake Wairarapa -	0	0	43	43
	Lake Wairarapa -	3	5	47	55
	Lake Wairarapa -	0	0	0	0
	Lake Wairongomai	2	2	0	4
	Masterton Sewage Ponds	25	29	0	54
	Matthews Lagoon	2	1	0	3
	Otaki Sewage Ponds	67	16	0	83
	O-Te-Pua Wetland	4	3	0	7
	Pounui Lagoon	2	1	0	3
	Pukepuke Lagoon	51	26	0	77
	Smiths	6	2	28	36
	Voss Lagoon	19	20	0	39
	Waikanae Sewage Ponds	54	26	0	80
	Waitawa Lake	30	16	0	10
	wanawa Lake	30	16	0	46
	Waiterere Beach Road	0	0	0	0
Region					
Region	Waiterere Beach Road West Coast Site	0 <b>Males</b>	0 Females	Unknown Sex	0 <b>Total</b>
Region	Waiterere Beach Road West Coast Site Barry Town Lagoon	0 <b>Males</b> 3	Females	0	0
Region	Waiterere Beach Road West Coast Site Barry Town Lagoon Blaketown Lagoon	0 <b>Males</b>	0 Females	Unknown Sex	0 <b>Total</b>
Region	Waiterere Beach Road West Coast  Site Barry Town Lagoon Blaketown Lagoon Hokitika Oxidation	0 <b>Males</b> 3 14 12	0 Females 2 7 12	Unknown Sex 0 0	0 Total 5
Region	Waiterere Beach Road West Coast  Site Barry Town Lagoon Blaketown Lagoon Hokitika Oxidation Lake Brunner - Iveagh	0 <b>Males</b> 3 14	Females 2 7	0 Unknown Sex 0 0 0 0	0 Total 5 21 24 0
Region	Waiterere Beach Road West Coast  Site Barry Town Lagoon Blaketown Lagoon Hokitika Oxidation Lake Brunner - Iveagh Lake Brunner - Swan	0 <b>Males</b> 3 14 12	0 Females 2 7 12	Unknown Sex 0 0	0 <b>Total</b> 5 21 24
Region	Waiterere Beach Road West Coast  Site Barry Town Lagoon Blaketown Lagoon Hokitika Oxidation Lake Brunner - Iveagh Lake Brunner - Swan Lake Ianthe	0 Males 3 14 12 0	0 Females 2 7 12 0	0 Unknown Sex 0 0 0 0	0 Total 5 21 24 0 14 7
Region	Waiterere Beach Road West Coast  Site Barry Town Lagoon Blaketown Lagoon Hokitika Oxidation Lake Brunner - Iveagh Lake Brunner - Swan Lake Ianthe Lake Poerua	0 Males 3 14 12 0 8	0 Females 2 7 12 0 6	0 Unknown Sex 0 0 0 0 0 0	0 Total 5 21 24 0 14
Region	Waiterere Beach Road West Coast  Site Barry Town Lagoon Blaketown Lagoon Hokitika Oxidation Lake Brunner - Iveagh Lake Brunner - Swan Lake Ianthe	0 Males 3 14 12 0 8 4	0 Females 2 7 12 0 6 3	0 Unknown Sex 0 0 0 0 0 0 0	0 Total 5 21 24 0 14 7
Region	Waiterere Beach Road West Coast  Site Barry Town Lagoon Blaketown Lagoon Hokitika Oxidation Lake Brunner - Iveagh Lake Brunner - Swan Lake Ianthe Lake Poerua Lake Ryan Mahinapua	0 Males 3 14 12 0 8 4 7	0 Females 2 7 12 0 6 3 7	0 Unknown Sex 0 0 0 0 0 0 0 0 0 0	0 Total 5 21 24 0 14 7
Region	Waiterere Beach Road West Coast  Site Barry Town Lagoon Blaketown Lagoon Hokitika Oxidation Lake Brunner - Iveagh Lake Brunner - Swan Lake Ianthe Lake Poerua Lake Ryan	0 Males 3 14 12 0 8 4 7 0	0 Females 2 7 12 0 6 3 7 0	0 Unknown Sex 0 0 0 0 0 0 0 0 0 0 0 0	0 Total 5 21 24 0 14 7 14 0
Region	Waiterere Beach Road West Coast  Site Barry Town Lagoon Blaketown Lagoon Hokitika Oxidation Lake Brunner - Iveagh Lake Brunner - Swan Lake Ianthe Lake Poerua Lake Ryan Mahinapua NE Shore Lake Brunner North Cobden Lagoon	0 Males 3 14 12 0 8 4 7 0 0	0 Females 2 7 12 0 6 3 7 0 0	0 Unknown Sex 0 0 0 0 0 0 0 0 0 0 0 0 0 0 0 0	0 Total 5 21 24 0 14 7 14 0 0
Region	Waiterere Beach Road West Coast  Site Barry Town Lagoon Blaketown Lagoon Hokitika Oxidation Lake Brunner - Iveagh Lake Brunner - Swan Lake Ianthe Lake Poerua Lake Ryan Mahinapua NE Shore Lake Brunner North Cobden Lagoon Pheonix Meat Works	0 Males 3 14 12 0 8 4 7 0 0 4	0 Females 2 7 12 0 6 3 7 0 0 3	0 Unknown Sex 0 0 0 0 0 0 0 0 0 0 0 0 0 0 0 0 0 0 0	0 Total 5 21 24 0 14 7 14 0 0 7
Region	Waiterere Beach Road West Coast  Site Barry Town Lagoon Blaketown Lagoon Hokitika Oxidation Lake Brunner - Iveagh Lake Brunner - Swan Lake Ianthe Lake Poerua Lake Ryan Mahinapua NE Shore Lake Brunner North Cobden Lagoon	0 Males 3 14 12 0 8 4 7 0 0 4 5	0 Females 2 7 12 0 6 3 7 0 0 3 2	0 Unknown Sex 0 0 0 0 0 0 0 0 0 0 0 0 0 0 0 0 0 0 0	0 Total 5 21 24 0 14 7 14 0 7 7

# Appendix 5

## Count site details

Region	Auc	kland/Waikato	)		
	Site	Map No	Grid Ref	Access Details	Ref No
	Beachlands	R11	775-874	North Beachlands Marina "Pine Harbour"	433
	Black Lake,	S13	913-189		378
	Caldwells Dam	R13	847-175	Through Andrew Caldwells Farm, past woolshed, see dam from top of hill. Farm is first on right (North) past Glen Murray Hall SH22	578
	Cambridge Oxy.	S15	243-642		400
	Cathcart Property	y S12	910-370	From Mill Creek, left boat and walked McKenzie stopbank. Scanned Cathcart from McKenzie	436
	Chick's Pond	T13			391
	Clarks Bay	R12	665-540	Private	581
	David Saxton	R13	881-146		609
	Duck Creek -	T11	623-568	Access by road (Hikenai- Pauanui Rd 16acre "sanctuary" opp Tanners Sawmill. Small numbers present for last 6 years	437
	Finlayson Road	S12	038-333	From findlayson Road	376
	Firth of Thames	T12	312-400	From landing (Pipiroa Landing)	377
				Very popular shoveler counts	
	Fisher Pond	T13	324-225		390
	Francis's Pond				559
	Friedlanders				561
	Hahei Oxy.Ponds	s T11	605-808		387
	Helensville Oxy.	Q10	393-038		370
	Helensville	Q10	400-010	From side of Mangakura Road	534
	Howarth	T13	490-030		397
	Huntly Oxy.	S13	023-055		395
	Karaka Lakes	Q10	264-092	woodhill Forest Block 7b. Note may be closed due to deer hunting. Access via gate immediately of Lake Kereta (marked no trespassing) thence 100m to locked forest gate, past Karaka Lake No. 1along Decon Road, thence next track left	535

#### along forest boundary

Kidds, Karaka	R12	722-562		445
Kopuatai West	T13	326-259	Checked most ponds from Dagger Road to the Waikaka River along the side of the Piakp River.	446
Lake Areare	S14	045-905		406
Lake B	S14	085-890	Through andrew Singers property	402
Lake C	S14	082-895	Via Andrew Hayes	403
Lake D	S14	072-894		404
Lake E	S14	105-865		405
Lake Harihari	R16	610-310		412
Lake Huiputea -	S16	040-326		453
Lake Kimihia	S13	040-112		394
Lake	S14	060-715		454
Lake	S15	053-610		407
Lake Ngaroto	S15	109-575	Used walking track around perimeter of Lake - viewing from all outcrops. Started from jetty finishing at rowing club approx 6km walk	408
Lake Ohinewai	S13	025-097	From Ohinewai Domain	384
Lake Pikopiko	S14	035-910		401
Lake Pokorua	R12	533-442	Awhiitu Peninsula. Private, scoped from private road end off Douglas Raod	611
Lake	S13	040-113	Access canal waikare- Rotokawau - boated length of lake until too shallow	383
Lake Taharoa	R16	625-360	By foot from Taharoa Village	410
Lake Waahi	S13	980-030	from crossing, under haulage road tunnell to Coalcorp plantings, to marae and back (includes bays and streams)	396
Lake Waikare	S13	060-175	From yacht club to refuge islands then down lake to Rotokawau entry.	380
Lake Whangape	S13	900-137	from Shuggs Landing to SE Arm to Swann Island to Tikotiko arm and back.	385
Leighton's Lake	Q10	310-113	95 Tuparekura Road	542
Main Karaka	260 (sheet Q10)	261-095	Parked car in Wilson's Road (at south end of Main Kareta Lake) Crossed private property of Geoff and Belinda Ward (025	530

			933 729) to get to eastern edge of Woodhill Forest. Followed a well formed track (heading south) that runs along the western margins of the Kareta South Lakes (H2+3) and also the Main Karaka Lake.	
Mangere Water	R11	670-705	Due to major works at the Ponds access is limited to Perimeter Roads	371
Matarangi Oxy.	T10	495-933		386
Meremere	S12	940-301	Drive along Island Block Road Treatment pond on RHS when coming off SH1 500m from turnoff	598
Miranda	S12	162-438	South of Pukorokoro and Miranda Streams	467
Murray Young	S13	043-054	Drive down Evans Road, over bridge, wetland on right.	616
Ngaruawahia	S14	005-931	Park in entrance to /ponds and walk approx 80 mtrs to ponds which are visible from the road	399
North Shore	R10	639-933	Along southern shore from plant to motorway box tunnel	369
Otorohanga	S16	050-345		409
Owera Oxy.	R10	605-102		368
Paeroa Oxy.	T13	455-215		413
Patetonga / Piako Peter	o T13 S13	323-230 035-265		389 381
Pike's Pond				558
Ralph Road	S13	015-059	Ralphs Road	393
Rhyburns Lagoo	nS12	924-378	From creek, walked along stopbank	375
Seagrove	R12	678-555	Through private property walked the foreshore from Clarks Creek 3.5km West	548
Strakas Refuge	R10	613-162	From weir to opposite teal	366
Te Awamutu	S15	115-538	Walked perimeter	411
Te Kuiti Oxy.	S16	983-186		414
Tee Head Pond	T13	392-192	Awaiti Canal	392
Thames Oxy	T12	370-450		388
Tuakau Oxy.	R12	797-357	From internal roads round ponds off Friedlander Rd	374
Waikato Delta	R13	655-292	Hoods Landing. Waikato Delta to top of windy channel.	373

	Wairewa Oxy.	R10	619-165	On foot from road entrance along stopbank	367
	Wattle Downs	R11	785-605		372
	Wellsford Oxy	Q09	487-425	From St1 used Ray McFaddens race to pond entrance - walked perimeter of ponds.	487
	Whangamarino	S13	995-265	Used boat from end Wattle Rd launched at Herlet's Hut, down Reo Stream, along Suttons causeway to Penninsula, then across country to scan by binoc to Lone Pine	476
	Whangapoa	T10	455-925	5 different points including inlets to Opitonui, Owera and Matarangi Stream	488
	Whitford	R11	743-859	cnr Potts and Clifton Rds - Ayrlies Pond owner Bev Conner	489
	Whitianga	T11	505-795	Via various farms and by boat	490
	Whitianga Oxy.	T11	510-820		379
	Whitney's Lake	S13	929-165	From roof of Whitney family hut.	382
Region	Cen	tral South Island			
	Site	Map No	Grid Ref	Access Details	Ref No
	All Day Bay	J42	438-526	Count from Waianakarua Beach Rd	77
	Bells Irrigation	J41	495-882	Count from Ross road off Ikiwai Raod at Tawhai. Count from road skirting pond.	519
	Bortons Settling	J41	358-895	Access via angler access/public road off SH 83. count while driving road that skirts pond.	518
	Devils Bridge	J41	480-722	Devils Bridge Road from Ardgown Road. Source of an Oamaru Creek tributary.	517
	Horseshoe	K38	762-553	From end of Connollys road walk south approx 800m along stopbank/beach. Count from beach	70
	Normanby	J39	707-378	drive to end of lagoon drive off Normanby road. Count from	73
				beach Dune	
	Old Orari Lagoon	n K38	834-623	beach Dune  Walk along beach north of river mouth and count from Beach dune starting near marcrocarpas	64
	Old Orari Lagoor	n K38 K38	834-623 784-573	Walk along beach north of river mouth and count from Beach	64 69

	Opini Lagoon	KSO	777 307	north, Count from about the macrocarpus row	00
	Orari Lagoon	K38	827-617	count from stopbank at the end of Parke rd.	65
	Otipua Wetland	J39	705-415	Count from public walking track around wetland	72
	Pareora	J39	681-329	Access along beach from freezing works	75
	Pareora Lagoon	J39	678-323	Park adjacent to freezing works, walk south along track and beach to lagoon (approx 500m further along bach from freezing works pond)	76
	Pig Hunting	J39	703-369	Access from end of Craigies road off SH1. count from top of beach dune and walk 800m along southern bank to count the top end of the lagoon.	74
	Rooneys Pond		646-055	Access off Myers or Hayman Road via farm track. Count from southern end in paddock.	554
	Saltwater Creek	J39	715-415	Walk true right of saltwater creek from SHWY 1 to sea and then along coast	71
	Smithfield		703-466	Count from car park (deer unloading area) off Westcott Road (back entrance to Smithfield works)	555
	Spider Lagoon	K38	816-607	Access from end of Macaulay rd. walk north along stopbank. Count all water visible until standing near centre of the laggon complex	66
	Wainono	J40	640-100	count using spotting scope from both sides. Western side from the end of Clay road opposite café. Eastern side count from two or more central points whilst driving along beach dune track	78
	Wainono Reserv	e J40	645-086	Access from Poingdestres rd. count from top of dune using spotting scope	79
	Washdyke	J39		Park near train overbridge, walk along beach, count from two central points on beach.	429
Region		tern			
	Site	Map No	Grid Ref	Access Details	Ref No
	Aniwhenua	V16	410-126	Access at Rabbit Bridge or Dam. Count from Kopuriki Bridge first (upstream and	12

From end of Connollys road,

Opihi Lagoon

K38

779-569

68

			downstream). Good idea to do this area by Kayak and lower lake by motor boat.	
Awaiti Wildlife	V15	453-577	Access off Gregg Road.	7
Bethleham	U14	853-858	SH 2 Tauranga, turn rigth at Bethleham round-about into Bethleham Road, right into Westmorland Rise, and follow down to first wetland	550
Bookers Pond	V15	356-442	The outlet is used for sprinklers on the effluent ponds.	20
Braemar Lagoon	V15	382-507	Braemar Road	25
East Valley	V15	361-449	Really two ponds. Count top pond when first comes into view as drive down hill (from Hogg Road entrance) and bottom pond once have driven down to bottom of hill and along shoreline short distance adjacent to main pond. This flows into pond 3.	21
Kaituna Cut	V14	110-780	End of Ford Road	27
Kaituna Wildlife	· U14	070-780	Access off Parr Road, where road takes a sharp right angle to the West.	9
Kawerau Road	V15	330-410	Kawera Road. Rotopatoka Trust for permission	26
Lake McLaren	U14	779-722		416
Matata Wildlife	V15	410-615	Access off SH 2. Can get good view from on top of sand dunes.	8
Poverty Bay	Y18	440-694	via Golf Club	575
Repongaere Lak	e Y18	345-780	Though John Tuhoe's property. Access track to ridge line which overlooks the lake. 4WD when dry.	18
Rerewhakaaitu	V16	160-170	Access off Brett Road or Ash Pit Road.	11
Rotoitipaku	V15	358-427	As coming from Rotorua to kawerau go through first set of traffic lights (offices go left big car park opposite) there is an overhead road with access to it off to right off SH34. Go over bridge and head towards river will need to phone 07-323-3456 to get to open green gate (Saftey Card No. 3395 exp 4/8/2010). From Norsk Skog Effluent Plant	23
Rotomahana	V16	110-200	Turn off Waimangu Road into Wairua Road then follow angler access signs to Lake.	10

	Rotoroa Lake	V15	360-445	Is called pond 4 & is the pond before the outfall into the Tarawera River. First large pond come to when coming via Hogg Rd entrance is Pond 3 count them (ie 3& 4) as one pond	19
	Tamurenui Lake	V15	375-460	Access off SH 30.	24
	Thornton Lagoon	W15	518-583	Access off Thornton Road	532
	Urupa Lake	V15	359-430	From Norske Skog Tasman Effluent Plant	22
	Whakaki	X19	040-300	View from railway line. Eastern side viewed from Max Pakus or A Power? Access via 1st gate on left when traveling from Whakaki to Wairoa when you first reach the lake. Whakaki Farm Brownrig - Manager Wayne Feck Manager 06-838-3998. Other access to the Eastern end can be through via Whakaki Trustees harold Ngarimu??? Brownrigg Manager Pane Hook 06-8377654. Trustee Paul Teaho 06-8384043. Permission on sign 06-8377901	17
Region	Haw	vke's Bay		C	
	Site	Map No	Grid Ref	Access Details	Ref No
	Site Clive East Road	_	<b>Grid Ref</b> 479-728	Access Details  Estuary that starts at the end of old Ferry Road in Clive. There is a cycle path along the estuary	<b>Ref No</b> 587
		_		Estuary that starts at the end of old Ferry Road in Clive. There is	
	Clive East Road	v21 V23	479-728	Estuary that starts at the end of old Ferry Road in Clive. There is a cycle path along the estuary  Access sign off Race Course Road by cattle stop (past race	587
	Clive East Road Hatuma	v21 V23	479-728 110-255	Estuary that starts at the end of old Ferry Road in Clive. There is a cycle path along the estuary  Access sign off Race Course Road by cattle stop (past race course)  Access off Mangarara Road.  Stop at the gate that's sign posted for lake viewing point - walk along fence at top and walk	587 529
	Clive East Road  Hatuma  Horseshoe Lake	v21 V23 v22	479-728 110-255 310-360	Estuary that starts at the end of old Ferry Road in Clive. There is a cycle path along the estuary  Access sign off Race Course Road by cattle stop (past race course)  Access off Mangarara Road.  Stop at the gate that's sign posted for lake viewing point - walk along fence at top and walk towards lake for 5- 10m  Access of Taihape Road. Second gate after cross the Ohiwa Stream. Follow farm track around base of hill. Gate is next to a sheep dip. Farm owners are Selwyn Dorward Alness Farm	587 529 579
	Clive East Road  Hatuma  Horseshoe Lake  Hurimoana	v21 V23 v22 V21	479-728 110-255 310-360 297-767	Estuary that starts at the end of old Ferry Road in Clive. There is a cycle path along the estuary  Access sign off Race Course Road by cattle stop (past race course)  Access off Mangarara Road. Stop at the gate that's sign posted for lake viewing point - walk along fence at top and walk towards lake for 5- 10m  Access of Taihape Road. Second gate after cross the Ohiwa Stream. Follow farm track around base of hill. Gate is next to a sheep dip. Farm owners are Selwyn Dorward Alness Farm 644 Taihape Road, Hastings.  Shallow wetlands by Lagoon Farm parralel to Prebensen	587 529 579

				Road intersection. John & Raymer? Barrett, Lake Station 478 Lake Road.	
	Poukawa	V22	271-515	Access Settlement Road. Turn left at sign that says Private Access beyond this point. Travel down farm track until hit drain that enters Pokawa from South end. Can Launch boat/kayak here.	6
	Pump House	V21	431-830	Best access is from Tamatea Drive and walking down eastern side of drain.	14
	Roto O Kiwa	V22	232-475	At the end of Boundary Road turn left and follow farm track. Land is managed by Brownriggs. First pod is dry, other one is on the West side of the railway tracks.	3
	Runanga Lake	v21	427-860		16
	Turfrey Swamp	V21	428-870	From SH2, 200m past Turfrey Rd by Napier airport. Best done early am to get light right.	507
	Waitangi	V21	467-749	Off SH2, across Railway. Count from Railway embankment.	545
	Westshore Ponds	s V21	433-846	Turn off SH 2 at Westshore on to Watchman Road. Count birds from causway.	13
	Willow Dam	U23	085-205	Access off Nichols Road. Farm House Doug Mackie 852 Porongahau Road.	5
Region	Nel	son/Marlborough			
	Site	Map No	Grid Ref	Access Details	Ref No
	Aorere Estuary	M25	807-614	Road	309
	Aorere	M25	814-602	Road	310
	Aorere River	M25	824-593	Boat -Ruataniwha Inlet/Aorere Mouth	308
	Balfour's Pond	P28	970-618	From road bridge	256
	Bankhouse	O28	694-637	Canoe from south bank	268
	Bell's Island	N27	249-907	On NE Pond + other ponds	284
	Best Island	N27	233-896	From road. Corner besides estuary + bridges	285
	Big Lagoon	P28	035-624	From 4WD Track	251
	Carter's Pond	N27	174-845	With permission, downstream pond	290
	Casey Road Pond	d P29	024-466	From road	248
	Coastal	N27	137-028	All ponds cut off by highway, especially freshwater	292

			(Easton's)one	
Corder Pond	O27	367-968	From beside internal road. Remove as no longer holds	279
Duck Shooter's	P28	020-602	Top of terrace & Department of Conservation sign	255
Dune Lake,	M24	882-773	From vehicle track	313
Eastern Waimea	N27	275-868	From Whakatu Drive	280
Elterwater	P29	058-334	Gate/Hill past gravel stock pile, Mrs Sandall's front lawn	246
Ferrer Creek	N26	106-149	From both sides of Lodder Lane	299
Grove Arm	P27	862-927	From road	269
Grove Mill	P28	766-650	From behind winery	267
Grovetown	P28	916-695	From Crafar maimai, olive nursery to road side	263
Havelock Estuar	y P27	733-917	From vantage points from SH6	274
Island Lake,	M24	810-772	From vehicle track	314
Kaihoka Lakes	M24	756-726		317
Kenepuru Head	P27	044-035		271
Kidney Ponds	P28	042-611	From 4WD Track	253
Kumaras/Oxidat	i N26	125-119	From end of Staples St through eastuary to east of ponds down to coastal area	297
Kumera Estuary	N26		Walk down Northern boundary of Phil Peters horse paddock to get accurate count of birds between Kumueras carpark and oxidation pond carpark	501
Lake Grassmere	P29	095-415	SH 1 Clifford Bay Farm gate	247
Lake Jasper	P29	912-487	From vehicle halfway along lake	249
Lake Otuhie	M25	603-575		319
Lake Rotoiti	O31	588-677		245
Lake Rotorua	O31	583-663	Brian Seddon on both sides of lake	244
Lower Opawa				257
Lower Pelorus				275
Lower Waimea	N27	218-915	From Rough Island and O'Connors and out to boat ramp on Rabbit Island	282
Mahikipawa	P27	795-905	Boat	270
Mangarakau				318
Maori Is	P28	914-696	Drive along Maori Island Rd	262
Maori Lookout	P28	020-603		252

Mapua	N27	183-938	Grossis Point Reserve to Noman's Island	289
Mapua School	n27	177-955	Park at Mapua school - pond immediately behind school	590
Marahau	N26	108-235	High tide roosts at mouth of Marahau	302
Marlborough	P28	828-631	From Lake View Rd	266
Mississippi	P28	969-647	From True LH Stopbank	259
Motueka River	N26	115-138	From west bank road and from Kaiteriteri Road	298
Motueka	N26	123-102	From Motueka Quay only	296
Motupipi Inlet	N25	961-407	Boat - Mouth and estuary of Motupipi.River. On Foot at grid ref	304
Moutere Inlet	N27	141-022	From vehicle, especially at head and beside island	291
Mouth of	N27	197-921	From Hunter Brown Reserve and Equestrian Road	287
Neiman's Creek	N27	234-890	From track leading from corner of Lansdowne Rd and from Best Island road corner	281
North Wairau	P28	981-668	From Department of Conservation track beside large pines	261
Otarawao	O26	675-180	Ask Jeremy Foley	272
Otuwhero	N26	097-213	In estuary from Marahau Road	301
Oxidation Ponds	P28	969-632	All ponds including PPCS	258
Pakawau	M25	833-688	Road	311
Para	P28	898-780	By canoe from new pond outlet to Boat Point and Mackels & return	265
Parapara Inlet	M25	833-543	Road	525
Parapara Inlet	M25	832-526	Road	306
Pearl Creek	N27	210-904	End of Cotterel's Rd	283
Port Motueka	N27	113-080	High tide roost from York Park looking towards Wharf Rd	295
Puponga	M24	875-758	Road	312
Riverside Pond	N27			293
Riwaka River	N26	100-159	High tide roosts from Kaiteriteri Road	300
Robinson's	P25	785-434	D'Urville Island	273
Rough Island	N27	208-911	Old Waimea R channel to west	288
Saxton Field	N27	281-867	Off Station Road	513

	Takaka River	N25	933-431	Boat - Mouth and estuary of Takaka River from Rangitaeata to Waitapu Estuary	305
	Taylor Dam	P28	877-589	Flushed lake edges	264
	Te Aropipi	P28	996-652	From Boulder Bank, near Waverley wreck	254
	Traverse	N27	204-928	From bridge and drive along road on Southern side	286
	Triangle Lake	M24	883-768	From East	315
	Upper Lagoon	P28	977-633	From Harding's Rd and walkway	250
	Upper Moutere	N27	107-901	Various locations	294
	Wainui Inlet				303
	Wairau Estuary				260
	Wakapuaka	O27	465-034	From Maori Pa Rd	276
	Wakapuaka	O27	377-007	From northern access road	277
	Wakapuaka Pond	1 O27	375-990	Sewerside Drive and adjacent estuary	278
	Westhaven	M24	741-710	Ferguson's Letterbox	316
Region	Nor	th Canterbury			
	Site	Map No	Grid Ref	Access Details	Ref No
	Bromley	M35	870-415	Drove and walked around pond. 6 ponds in all.	131
	Cheviot Settling	O33	315-216		556
	Coopers Lagoon	M37	540-044	Viewed from McEvedys Road, then drove along beach side to top of lagoon in order to cover all bays.	205
	Greenpark	M36	672-152	From Eeglens? At Wolfs Road to Halswell River mouth. NB covers two Maps M36 & M37, E672 to 756, N152 to 210	417
	Harts Creek	M36	578-130	Along boardwalk North to South + use of hide. Access off Timber Yard Road	133
	Lake Ellsmere -	M36	820-130	Parked vehicle at both ends and walked along old rail enbankment.	514
	Lake Forsyth	M36	920-120	Started from top end of bay near Kinlock? Homestead; round bay to little river; through rushes & swamp & willows along eastern embankment to settlement and to outlet.	130
	St Annes	O33	253-320	Walked around the North Side from the entrance to Rentoul Park, to a point where the Western end of the water could	203

				be seen. Southern side not walked as ewes lambing.	
	Styx Mill Reserve	eM35	782-489	Styx Reserve Birds on all 3 ponds. Access via public walkway off Styx Mill road.	585
	The Sister	O32	306-347	Walked around Southern end of main pond to be able to see all of thewater area. NB the pond on the North side of the Sisters Rd alongside the entrance to the main pond was viewed from the road.	204
	Woodend Lagoor	nM35	860-645	Gladstone Road, then walk 400m to lagoon. NB Cannot walk around shore.	132
Region	Nor	thland			
	Site	Map No	Grid Ref	Access Details	Ref No
	Ararua	Q08	152-707	12.4 km on Ararua Rd from SH 12. 10 Ha irrigation lake on edge of road Jackson's prepoerty.	428
	Aupouri Forest	N03		Travelled 5km North of Lake Bullrush to un named lake . Situated in D.O.C RESERVE. Just North of Swan Lake.The Greid ref for this sis wrong	153
	Aupouri Forest	NO3	051-072	Access on foot at end of Road	152
	Borrowcut	QO6	026-021	Turn left off State Highway 1 next to Hikurangi and follow Jordan Valley Rd until the Wairua River bridge is reached. Cross bridge and turn right then follow stopbank Rd until wetland is reached on the right hand side.	155
	Dargaville	PO7	091-085	Turn left off State Highway 14 just over bridge prior to entering Dargaville. Follow road to pondes.	147
	Doug Donaldson	Q08	381-595	Farm track past Burnt? 1/2 round shed off Ranganui Road off Oneriri Road Kaiwaka. Farm for sale. Doug Donaldson 09- 431-2228	580
	Flaxmill Wetland	I PO7	089-087	Located off Waihue Rd, Northwest of Dargaville (5km). Observed from town end (Southern Pond)	533
	Glinks Gully	P08	886-691	In gully on left approx. 250m down Glinks Road	599
	Greenheart	P07	062-004	End of Bob Taylor Rd and walk in	586

Hikurangi	Q06	026-021	Turn left into oxidation ponds off Jordan Valley road from state Highway 1 near Hikurangi. Ponds situated at the end of the raceway.	138
Hokianga	O05	563-428	Short drive from township. (Western side of bight) Clear. Bino observation.(7x50)The grid ref for this site was wrong think I have corrected it?? (MM)	143
Kaikohe	PO5	050-083	Take TePua road off state highway 1. The whole lake has a road in close proximity to the lakes periphery. Bordering landowners are very helpful.	142
kaikohe	P05	853-415	Accessed of Cumbers Road, South of Kaikohe on Mangakahia Road.	503
Kaitaia	O04	316-768	303 Bonnett Road	608
Kaiwaka Rail	Q08	381-596	Off Ranganui Road (past woolshed) new manager is Brett Best 021956-676	602
Karikari	O03	446-036	Inland Road Karikari through recycling depot	606
Kauri Dairy	Q06	018-029	Access is via Dairy farm raceway prior to Dairy Company entrance when heading North. Follow race until settling pond is reached.	139
Kawakawa	P05	062-448	Off Mill Road near Kawakawa on SH1	504
KeriKeri	PO5	004-060	Access is via Te Wairoa Rd near Haruru Falls.Check Topo for details.	150
Lake Manuwai	P04	893-691		531
Lake Omapere	P05	819-493	6 km North of Ohaewai on SH 1	426
Lake Ora	Q06	011-027	Able to walk around lake. Lake area approx 7 acres.	506
Lake Owhareiti	P05	964-455	Accessed off Ludbrook Road off SH 1 at Pakaraka	425
Mangawhai	R08	521-680	The sanctuary gated subdivision wetlands and ponds off Robert Hastie Drive	594
Marua	QO6	035-025	Private irrigation dam. Access through farm.	141
Matakohe	QO8	065-014	Turn right off State Highway 12 when heading to Ruawai into Oparakau Rd. Follow Rd till Ball Rd is reached . Follow Ball Rd, then take the first left into	149

ľ	Murphy Rd. Irrigation dam is	12
1	Hectares in size on private	
I	property.	

Mimiwhangata	Q06	403-103		502
Ngunguru	Q06	465-183	Off Waiotoi Road on LHS long driveway opposite No. 3132 Ponds tucked into hill	607
Opahi Swamp	P06	038-335	Off Motatau Road near Maromaku from SH1	505
Port Marsden	Q07	418-920	3.9km on right from Marsden point roundabout on SH15A opposite Development gravel site Access through farm gate then Ta5ranaki gate.	595
Pouto Peninsula	QO9	135-387	Turn right just before road bridgeon Pouto road. Bridge is approx 2.5km before the end of the road.Follow road until Lake is sighted on the right hand side.	144
Pouto Peninsula	PO9	042-042	Turn right off Pouto Peninsula onto Ari Ari Rd, follow road until the first t rack on the left is encountered. Follow track until lake is spotted.	146
Pouto Peninsula	PO9	004-049	45 KMS from Dargaville on Pouto Rd. Lake is visual from road on right hand side heading South.	148
Pouto Peninsula	QO9	014-038	Same as Lake Rotokawau except lake is on the left hand side of the road as one proceeds.	145
Rawene	O05	564-432	393 Rawene Road Private Pond off Rawene Road between oxidation pond and hospital	613
Rawene	O05	566-408	Off Rawene Rd park in old siding 1.5km up Rawene Road on RHS. Walk into plantation forest to view wetland	593
Red Hill	R08		Off Red Hill Cemetry Road on Leith McKenzie property	427
Ruakaka			Ponds off Imovale Road	424
Smiths Irrigation	Q06	214-222	Private Farm Race Leading from Tanekaha Road, Off Jordan Valley Road	552
Souther	P05	908-595	Access on foot from Wiroa Road Past Kerikeri Airport.	415
Taipa Marsh	O04	514-884	242 Taipa View Road	604
Taipa Oxidation		524-891	Off Taipa Orruru Road	605
Waipu	Q09	040-078	Situated near township. The	135

				grid ref for this site is wrong	
	Waipu Oxidation	Q08	432-794	120 Nova Scotia Drive, Fontera supplier #11742. Take farm track to the right follow the river for 1km then turn left onto farm track heading into dune scrub on hill	596
	Wairua wetlands	Q06	206-203	F&G and DoC sign on swamp Road just past Ballance Fert Silo on LHS Road	592
	Waitangi	PO5	003-064	Check topo for access via KeriKeri township.	151
	Waro Lake	Q06	274-230	Go into Hikurangi township, drive past recycling/rubbish station down side road (east of main road). Lake at end of side road.	570
	Wellsford	Q09	487-425	First turn right off State Highway 1 past Golf Course.Oxidation ponds situated at end of road.	134
	Whakapara River	· Q06	024-027	Access off state highway 1 where the road crosses the Whakapara river. Follow Southern river bank.	140
	Whangarei	Q07	005-030	Aprox 1km down RewaRewa Rd off State Highway 1 when	154
				entering Whangarei. Easy access from road edge through gates. District Council owned property.	
Region	Otaș	go		from road edge through gates.	
Region	Otaş <b>Site</b>	go <b>Map No</b>	Grid Ref	from road edge through gates.	Ref No
Region	·		<b>Grid Ref</b> 576-362	from road edge through gates. District Council owned property.	<b>Ref No</b> 584
Region	Site	Map No		from road edge through gates. District Council owned property.  Access Details Behind Nash Park. Accross	
Region	Site Balclutha	<b>Map No</b> H46 H46	576-362	from road edge through gates. District Council owned property.  Access Details Behind Nash Park. Accross (NW) from Balclutha township Through gateof sewage pond turn right approximately 250m to point where all of the pond can	584
Region	Site Balclutha Balclutha	<b>Map No</b> H46 H46	576-362 583-334	from road edge through gates. District Council owned property.  Access Details  Behind Nash Park. Accross (NW) from Balclutha township  Through gateof sewage pond turn right approximately 250m to point where all of the pond can be seen.  Counting point from 20m above trail, on hill @ 300m from lake. Plus count where possible on	584 163
Region	Site Balclutha Balclutha Big Boggy Burn	<b>Map No</b> H46 H46	576-362 583-334	from road edge through gates. District Council owned property.  Access Details  Behind Nash Park. Accross (NW) from Balclutha township  Through gateof sewage pond turn right approximately 250m to point where all of the pond can be seen.  Counting point from 20m above trail, on hill @ 300m from lake. Plus count where possible on	584 163 583
Region	Site Balclutha Balclutha Big Boggy Burn Big Boggy	<b>Map No</b> H46 H46 F9	576-362 583-334 827-241	from road edge through gates. District Council owned property.  Access Details  Behind Nash Park. Accross (NW) from Balclutha township  Through gateof sewage pond turn right approximately 250m to point where all of the pond can be seen.  Counting point from 20m above trail, on hill @ 300m from lake. Plus count where possible on North side of wetland  #188 off Gimmerburn/ Waipata Rd. Geoff Winmall new owner	584 163 583

Camerons Dam	H41	650-750	Drive up Hills creek Road off Oturehua Road through the Ida Valley turn left into McKnight Road it is right beside the road. (Please check grid reference as this was guess from instructions and Google Earth)	600
Carr's Oxbow	H42	736-445	From gate 1/2 way down hill on Pateroa - Puketoi Road LHS	423
Creamery RD	H42	803-543	From Creamery Road	183
Diamond Lake	E40	446-981	Old day use picnic area midway off Gly/Paradise RoaD NE end.	192
Duffys Lane			Drive along fence line from Duffys lane to end of willow view driveway	182
Finegand WR	H46	586-631	Walked flood bank on SW bank	164
Flood Free				165
Frankton Arm	F41	737-668	Kawarau Falls Motor camp pier south side at outlet	191
Glenorchy	E41	461-860	Elevated above lagoons midway on road eastern shore	194
Hawksbury	j43	321-146	Waikouaiti - Walked along the stop bank in the centre of Hawksbury Lagoon	176
Hoopers Inlet	I44	290-800	Glassed area from Kohuka (outlet) to Hoopers Inlet Road along Hoopers inlet Road to Allans Beech Road, and along road to Murray Farm Point?	171
Inch Clutha	H46	592-345	Drove along road next to main ponds	161
Kaikorai Estuary	7		From standing next to bridge on main road.	169
Kaitangita	H46	663-300	From Road	159
Kidds Rd			Standing on Southern side of pond	180
Kirkpatrick	E41	614-665	Outlet North end of lake	189
Kogans Bridge				181
Lake Dunstan				197
Lake Dunstan	G41	170-801	Gilmoree Rd off SH6. Drive to end of road through gate walk up hill to get some elevation for glasing	582
Lake Hayes	F41	802-725	Bendmeer Reserve and Aslo counted GR 797-737 Mill creek confluence reserve north shore	190
Lake Johnson	F41	736-695	Elevated position above lake on east shore	196

Lake Tuakitoto	H46	647-379	Stationary from anglers access gate at NE corner of main lake	158
Lake Waihola	H45	855-620	From Titi Road (GR 855-620).	166
Lake Waipori	H45	852-677	From Bert O'Briens front lawn	168
Lone Pine	I42	080-357	Off Golden Point Road?	547
Mathias Dam	H42	840-500	Access through Anglers Access point off Patearoa - Waipiata Road. From hill behind shooters hut.	184
Matukituki Valle	ey			200
McSkimmings	h41	657-803		571
Merton Arm			Walked 3/4 length of estuary along SH1	174
Middlemarch Minaret Station			From access road.	179 199
Moke Lake	E41	612-685	Elevated point off track SE corner	195
Old River	H46	647-258	Walked NW side from Sth to Nth mouth of Clutha	160
Paddock Bay				198
Palmerston	J43	325-235	Walked length of pond (West Shore) adjacent to Horse Range road	178
Papanui Inlet	J44	310-820	Glassed from Inakays? Road over entrance area, then along Cape Saunders? Road, Papanui Inlet Road to Dicks? Road, then along edge of inlet to cribs.	172
Patersons Dam	H42		Off Moa Creek Road, Ida Valley Station	564
Prison Oxidation	H45	789-532	Oxidation ponds can be seen off Back Road	597
Puerua River	H46	639-244	Turn off Kaka Point Road down farm track to the fishing hunts at river mouth	615
Ranfurly	H42	823-591	Behind Ranfurly Township	187
Reid Lake	E40	455-947	Along high terrace, east side midway?	193
Rutherfords	H42	863-578	Off Waipata - Naseby Road. From dam wall at SW corner	186
Sinclair Wetland	H45	835-645	From Road to SW at top of the hill (GR 835-645) and from boat ramp	167
Stirling Oxidation	nH45	621-342	From gravel Road at GR H46 621 342	162
Stoney Ck			walked along the Southern Shore	177

	Styx	H43	698-270	Off the upper Taieri - Paerau Road	572
	Taieri Lake	H42	894-548	From high ground at GR H42 895-545	185
	Taieri Mouth	I45	925-559	Off Akatore Rd, Behind Taieri Mouth School	588
	Takitakitoa	I45	916-626	Off Takitakitoa Road - access true left bund wall	601
	Tomahawk	I44	191-755	Glassed area from Tomahawk Road	170
	Tomahawk	I44	198-656	From behind hall and Northern carpark and track	365
	Waikouaiti	I43	270-076	Counted birds by standing on the north shore	175
	Wanaka				201
	Winmill Dam	H42	766-561	Crn of Gimmerurn-Waipiata Road and Patearoa-Maniotot Road	617
Region	Sou	thland		Note	
	Site	Map No	Grid Ref	Access Details	Ref No
	Acton Downs	E44	453-994	Adjacent Acton Downs Homestead	98
	Big Lagoon	E46	530-455	Through Tony Riegers property	543
	City Lagoon	E47	520-095		523
	Daffodil Bay	E47	487-048	From Sandy Point track to Daffodil Bay - walking track to North and grassed area to West.	568
	Dawson City	D43	107-157	Via Wilderness Road	106
	Gore Oxidation	F45	962-464	Located on southern outskirts of Gore	93
	Invercargill City	E47	524-095	From Bluff Rd, on new walking track	538
	Invercargill	E46	520-100	Via city tip	102
	Lake Murihiku	E46	457-120	Via Mark Sutton's paddock	103
	Lake Te Anau	D43	944-163		521
	Lake Te Anau	D43	955-163	Shoreline adjacent Te Anau Golf Course	105
	Little Lake	F47	770-965	Via eastern end Lake Waituna	92
	Lumsden	E44	552-857	Located via .5km SW of Lumsden via NS Transport access road	96
	Mataura	F46	896-348	Located I km south of Mataura on true right of Mataura River	94
	Outlet Area	D43	015-135	Via public right of way though O. Buckinghem farm.	107

	Peter Menlove's	E44	523-761	At Caroline adjacent State Highway 6	97
	Riversdale	F44	760-723	Located on Dunn and Cody Road 3kms west of Riversdale.	95
	Ryan's Pond	E44	379-780	Via Castle Downs Road	99
	Te Anau	D43	982-207	Adjacent left bank lower Upukeroa River	104
	Waimatuku	E46	375-173	Adjacent mouth of Waimatuku Stream	100
Region	Wallacetown Tar	E46 anaki	482-187	Adjacent Makarewa Stream	101
	Site	Map No	Grid Ref	Access Details	Ref No
	Eltham	Q20	225-953		576
	Geary Road	Q21	299-678	Southern side of Manutahi Raod at the Geary Road corner. Go into paddock on LHS of lake	45
	Hawera	Q21	189-762	Off Fairfield Road off SH3 or Manawapou Road	41
	Hawken's	R22	536-503	Off the end of Hawken Road, follow track round to the right and along fence line. Climp to top of highest mound.	52
	Ihupuku Road	R22	522-557	Ihupuku Raod opposite the end of Lennox Road	50
	Julian's Lake	P21	870-902	Off SH45 just north of Watino Road	40
	Kaitoke Lake	R22	871-360	Kaitoke Road. From Pritchard property, top of farm track	56
	Lake Grassmere	S22	929-333	SH3, From drive way track shown on topomap	60
	Lake	R22	503-555	From Ihupuku Road	49
	Lake Kohata	R22	876-350	Kaitoke Road. Access track from road	57
	Lake Marahau	R22	656-497	Waitotara. Marahau Road, 'Marahau'. Follow tracks to southern and northern ends of lake	54
	Lake Oturi	Q22	490-572	On RHS of Waverley Beach Road heading toward the sea. Entry on lake front (drives birds to far side of lake), then enter Dairy No.90, go into left hand paddock at the second set of gates (the one with a single pine tree in it), go to far bottom corner of paddock, across stile, out on boardwalk to maimai	48
	Lake Pauri	R22	895-343	Pauri Road. At east end of lake,	59

			from road	
Lake Ratapiko	Q19	248-213	Ratapiko Rd	537
Lake	S22	940-326	SH3 Ken McDowall's place	61
Lake Waiau	R22	540-548	Off Ihupuku Road, walk from southern end half way up the north-western side	51
Lake Waikato	R22	628-513	Russell Road, stables entrance. Roger Handley 3074 SH3 to access Northern end of lake follow race.	53
Lake Waipu	S23	940-269	Rangatahi Road. Through gate with railway irons down to below woolshed	63
Lake Westmere	R22	810-436	Rapanui Road. Enter at Westmere Refuge sign	55
Lake Wiritoa	R22	884-346	SH3&Kaitoke Road. North arm accessed from Campbell's property (SH3), view points also ski club and Scoutlands	58
Lower Ball	Q21	305-664	Up farm race by cowshed and onto gravel track to centre of cresent shaped lake	46
Lower Taumaha	Q21	278-697	Through gate on RHS near lower end of lower Taumaha Road, Manutahi	44
Manaia	P21	062-803	At the end of Sutherland road	612
Milne's Lake	Q21	208-757	Left hand lake at the end of Nowell Road off Manawapou Road Hawera	43
Nowell's Lake	Q21	204-760	Right hand lake at the end of Nowell Road off Manawapou Raod, Hawera	42
Opunake	p20	817-953	Off SH 45	574
Opunaki Lake	P20	842-938	?	603
Patea Oxidation	Q22	372-590	From gate on Motor Camp Road	536
Ratana	S23	949-272	Rangatahi Road, 2 ponds	62
Spence Road	Q21	325-652	RHS by old dairy shed. Park by shed and walk across concrete crossing and then left to centre of cresent shaped lake	47
Stratford	Q20	224-061	Victoria Road Stratford	577
Waverly	Q22	492-583	Turn right over railway line 700m down Waverly Beach Road from Waverly.	546
Wel	lington			
Site	Map No	Grid Ref	Access Details	Ref No
Barton's Lagoon	S27	041-018	Form Featherston via Murphy's	526

Region

			Line and Lake Domain Road. Barton's Lagoon is immediately north of the toilet block situated under pine trees at Lake Domain, it is immediately west of the adjacent count sites at Lake Domain wetland.	
Carterton	S26	203-154	Turn off SH 2 onto Dalefield Road. Entrance to sewage ponds is sign posted.	497
Duncans	S24	232-966	Owner: William Duncan 0274431998	232
Featherston	S27	077-949	Turn off State Highway 53 onto Donald Street and then turn right onto Viles Road. Entrance to sewage ponds is the first turn on the left along Viles Road.	528
Foxton 3	S24	014-838		495
Foxton 4	S24	014-845	Nigel Sexton 06-329-9797. turn off main road by water tank drive along farm track as far as possible Gap between 3 & 4 on left.	562
House Lake	S24	016-865	1st lake on LHS of Rd, En route to Lake Koputara. Mr Sexton 06-329-9797	563
Kaikokopu Lake	S24	022-898	Owner Charlie Pederson, Access via Himitangi Beach Road 404. Combination Lock 1310	566
Kourarau Dam	T27	371-093	From Gladstone via Tupurupuru Te Wharau Road	243
Lake Domain	S27	044-012	From Featherston via Murphy's Line and Lake Domain Road. To avoid any confusion the count site is not the Lake Domain Lagoon but the wetland immediately adjacent to Simmonds Lagoon at the far eastern boundary of Lake Domain.	238
Lake Koputara	S24	018-869	Owner: Tom Willis 06 327 7397	228
Lake Omanu	S24	009-816	Owner: Wellington Fish and Game	229
Lake Omanuka	S24	077-949	Owner: Cameron McKelvie 06 324 8526	226
Lake Pukekura	S24	140-816	Contact: Richard and/or Geoff George, 06 363 8576	230
Lake	S25	945-635	Off Hokio Beach.	235
Lake Rotowhero	S23	087-165	Owner: Jim McDonald 06 327 5566	225
Lake Wairarapa	S27	041-014	From Featherston via Murphy's	239

			Line and Lake Domain Road. Count site is immediately infront of the stand of Radiata Pine at Lake Domain camping ground.	
Lake Wairarapa	S27	004-940	Off Parera Road then along the stop bank on the south side of the Oporua Spillway. Count is made from the end of the stop bank.	241
Lake Wairarapa	S27	039-990	From Featherston via SH53 and Diversion Road, then access property of Jane Gillett to the mouth of the Otakura Stream.	240
Lake Wairarapa	S27	935-964	From Featherston via Western Lake Road. Count is made from the road side adjacent to the lake.	242
Lake	S25	910-528	From Main Street in Otaki, turn onto Te Rauparaha Street, and continue along Convent Road, and then past the Otaki Golf Course onto Wairongomai Road. The Lake lies to the west of the end of Wairongomai Road across farm land.	234
Lakeview Farm	S25	985-668	Turn off Hokio Beach Road onto Moutere Road. Farm managers residence is at the end of Moutere Road, from this point lagoon can be reached via farm tracks. Contact Lindsay or Wendy Smitt, farm managers.	236
Masterton	T26	355-202	Entrance to sewage ponds is sign posted on Manaia Road just south of intersection with Homebush Road.	496
Matthews Lagor	onS27	003-913	Turn off Kahutara Road onto Parera Road. From Parera Road walk down the access track to the edge of Matthews Lagoon and then follow the eastern shore of the lagoon south past to row of poplars until a clear view of the lagoon can be obtained.	498
Middle Lake	S24	016-868	This Lake is Between Koputara and House Lake	565
Otaki Sewage	S25	902-473	Turn off SH 1 onto Riverbank Road, the entrance to the sewage ponds is signposted.	500
O-Te-Pua	S25	938-498	Turn Off Statehighway 1 just before reaching the Forest Lakes Road turn-off on the left heading north. Contact landowner Graham Booth to arrange access (04 476 9603 or	527

	Pounui Lagoon	R28	878-803	Turn off Western Lake Road and travel along the stop bank that forms the northern shore of Lake Onoke.	499
	Pukepuke	S24	024-936	Dept Conservation, PNth, 06 350 9700	227
	Smiths	S23	101-021		494
	Voss Lagoon	S24	215-843	Owner: Max Voss 06 329 6835	231
	Waikanae	R26	827-377	Off State Highway 1, via Moana Road, turn left at Waikanae Bowling Club onto Ono Huiawa Street, then onto Field Way and William Street, turn left off William Street onto Rutherford Drive, entrance to Sewage Treatment Plant is at the end of Rutherford Drive, contact Kapiti Coast District Council on 04-9045700 to arrang entry.	233
	Waitawa Lake	S25	935-513	Off Forest Lakes Road	567
	Waiterere Beach	S25	985-682	Via the McKay property off Waiterere Beach Road	237
Region	We	st Coast			
	Site	Map No	Grid Ref	Access Details	Ref No
	Barry Town	k31	710-887	Drive down race on George Coutts (ph: 7311805) farm Count lagoon and small pond adjacent - take kayak to ensure small pond viewed adequately.	573
	Blaketown	J32	615-594	Count from Raleigh street and from Floodwall pump station	122
	Hokitika	J32	492-241	View from road.	516
	Lake Brunner -	K32	857-419	Boat 150m from shore along western shores of bay to end of Stormy Point	127
	Lake Brunner -	K32	854-448	Count via centre of Lagoon looking to both edges.	431
	Lake Ianthe	I34	160-920	Motor from jetty across lake to Raupo then anticlockwise around lake edge (150m off shore) 100m down outlet also.	120
	Lake Poerua	K32	865-315	Boatramp to lake outlet 150m offshore then down middle of lower lake to outlet stream.	129
	Lake Rotokino	I34	010-800	Up outlet creek then into western arm of lake. Count from outlet of that lake. Around southern lake edge 150m off shore to White heron lagoon. Then go into arm with hut at the end. (SW corner)	121

Lake Ryan	J31	625-629	Counted from access road to farm and from main road to Pt Elizabeth.	124
Mahinapua	J33	385-214	Anticlockwise around lake 100m off shore - up mirror creek 100m and down lake outlet	430
NE Shore Lake	K32	855-465	Start at yacht club ramp travel around Molloy, Howitt and Pah Bays 150m from edge. Stop at entrance to Iveagh Bay (separate count /survey line).	432
North Cobden	J31	620-614	Counted from tiphead road then from Jellyman Park for northern end.	125
Pheonix Meat	K32	763-579	Counted from dumping platform just through gate	128
Runanga	J31	661-672	Off Bathhouse Road to oxidation pond outlet.	123
South Cobden	J31	620-613	Off stopbank along road edge	126

## Appendix 6

## Sites counted each year

Table 6. Sites Counted by Region each year for 22 years

Site by year_Crosstab			
Region	Site		
Auckland/Waikato	Helensville Oxy. Ponds		
Auckland/Waikato	Lake Waikare		
Auckland/Waikato	Mangere Water Storage Ponds		
Auckland/Waikato	Rhyburns Lagoon		
Auckland/Waikato	Strakas Refuge		
Auckland/Waikato	Wairewa Oxy. Ponds		
Auckland/Waikato	Whitney's Lake		
Central South Island	Horseshoe Lagoon		
Central South Island	Saltwater Creek		
Central South Island	Pig Hunting Creek Lagoon		
Central South Island	Pareora Lagoon		
Central South Island	Pareora Freezing Works Lagoon		
Central South Island	Otipua Wetland		
Central South Island	Orari Lagoon		
Central South Island	Opihi Lagoon Sth Arm		
Central South Island	Opihi Lagoon Nth Arm		
Central South Island	Spider Lagoon		
Central South Island	Normanby Lagoon		
Central South Island	Wainono Reserve		
Central South Island	All Day Bay Lagoon		
Central South Island	Old Orari Lagoon		
Central South Island	Wainono Lagoon		
Eastern	Kaituna Wildlife Management Reserve		
Eastern	Aniwhenua Lake		
Eastern	Bookers Pond		
Eastern	East Valley Pond		
Eastern	Kawerau Road Pond		
Eastern	Matata Wildlife Refuge		
Eastern	Rotoroa Lake		
Eastern	Tamurenui Lake		
Eastern	Braemar Lagoon		
Hawke's Bay	Poukawa		
Hawke's Bay	Pirimu		

Site by year_Crosstab			
Region	Site		
Hawke's Bay	Westshore Ponds		
Hawke's Bay	Willow Dam		
Nelson/Marlborough	Havelock Estuary		
Nelson/Marlborough	Kumaras/Oxidation Ponds		
Nelson/Marlborough	Bell's Island		
Nelson/Marlborough	Best Island		
Nelson/Marlborough	Wakapuaka Pond		
Nelson/Marlborough	Moutere Inlet		
Nelson/Marlborough	Oxidation Ponds		
Nelson/Marlborough	Coastal Highway Pond		
Nelson/Marlborough	Port Motueka Estuary		
Northland	Borrowcut Wetland (Hikurangi Swamp)		
Northland	Hikurangi Oxidation Ponds.		
Otago	Palmerston Oxidation		
Otago	Mathias Dam		
Otago	Lake Tuakitoto		
Otago	Hawksbury Lagoon		
Otago	Creamery RD Pond		
Otago	Sinclair Wetland		
Otago	Stirling Oxidation		
Otago	Taieri Lake		
Otago	Tomahawk Lagoon (Upper)		
Otago	Rutherfords Dam		
Otago	Balclutha Oxidation		
Otago	Blakelys Dam		
Southland	Waimatuku Wetland		
Southland	Dawson City GMA		
Southland	Gore Oxidation Ponds		
Southland	Lake Murihiku		
Southland	Mataura Oxidation Ponds		
Southland	Outlet Area Kakapo Swamp		
Southland	Te Anau Oxidation Ponds		
Taranaki	Lake Oturi		
Taranaki	Julian's Lake		
Taranaki	Lower Ball Road		
Taranaki	Lower Taumaha Road		
Taranaki	Nowell's Lake		

Site by year_Crosstab	
Region	Site
Taranaki	Hawera Oxidation Ponds
Wellington	Duncans Lagoon
Wellington	Kourarau Dam
Wellington	Lake Omanu
Wellington	Lake Wairongomai
Wellington	Pukepuke Lagoon
Wellington	Voss Lagoon
Wellington	Waikanae Sewage Ponds